

# GEO Blue Planet 6<sup>th</sup> Symposium

Digital Solutions for Sustainable Oceans

OCT 31 ~ NOV 2, 2023 Seoul, South Korea







# Symposium Scope, Objectives, and Agenda

GEO Blue Planet is pleased to announce the 6<sup>th</sup> GEO Blue Planet Symposium, slated to be held from October 31<sup>st</sup>- November 2<sup>nd</sup> in Seoul, Korea. These symposiums are designed to increase regional linkages, promoting linkages between stakeholders and the observing community and gathering community feedback on the focus of GEO Blue Planet activities.

This year's symposium, themed *Digital Solutions for Sustainable Oceans*, is specifically geared towards improving GEO Blue Planet's engagement with Asian nations to expand the EO community of practice, strengthen local capacity and provide access to resources, tools, and services. The Korean symposium is scheduled to be held by establishing cooperative relationships with international organizations to enhance awareness of GEO Blue Planet in the Asia region.

This in-person event will feature Plenary Sessions centered on the GEO Blue Planet Core Action Areas of Stakeholder Engagement, Cooperation, and Co-design and Capacity Development. Additionally, It will include multiple sessions on Korean Marine Spatial Planning (K-MSP) and digital solutions, Thematic Workshops, and a highly interactive Symposium Forum.

#### **Programme**

#### **Plenary Sessions**

The Plenary Sessions will be designed to inspire various topics related to key activities of regional data conditions, tools and opportunities, stakeholder engagement and collaboration, and capacity development related to GEO Blue Planet. Additionally, this year's event will also cover the current state and issues of the ocean through international organizations and government agencies in the Asian region, as well as examples of institutional and technological applications using digital technology and information.

#### Introductory keynote presentation: International Organization

Asia has one of the largest ocean areas in the world and is rich in ocean resources and biodiversity. However, various ocean issues such as marine debris, coastal disasters, and overfishing, are occurring due to climate change, high population density, and industrial and developmental activities. To address these issues, region al countries and international organizations are pursuing various measures for ocean protection and development. In particular, international organizations develop and implement policies such as international laws and regulations related to the ocean, contributing to policy decision—making through knowledge—sharing and capacity-building programs, including research and data collection, and promoting practical solutions.

This session will briefly introduce the current status and issues of the ocean in the Asian region and explain the role of international organizations in solving ocean problems. Specifically, it aims to discuss the future vision of the ocean in the Asian area by focusing on concrete cases pursued by international organizations, such as cooperation in ocean information and technology between countries or regions, stakeholder engagement, and capacity building for solving ocean problems.

#### **GEO Blue Planet Session**

GEO Blue Planet is a very important international program that aims to promote an understanding of the marine and coastal ecosystems, support their conservation and sustainable management, and develop monitoring and prediction systems. It also se eks to develop policies and facilitate their implementation through data and informa tion sharing, research, and collaboration among stakeholders. The establishment of an Asian office and network of marine experts in the region is particularly significant given the importance of Asia as a major ocean region with rich marine resources and biodiversity, as well as significant ocean-related challenges.

This session will introduce the goals and vision, governance of the GEO Blue Planet international program, as well as the background and history of the establishment of the Asia office. We will also discuss the goals and vision for building a network of ocean experts in the Asia region and for promoting cooperation in ocean information and technology, and provide concrete implementation plans to achieve these goals. The aim is to enhance awareness of GEO Blue Planet and its Asia office and to enco urage collaboration and participation from domestic and international practitioners, experts, and stakeholders.

#### **Digital Solution Session**

To address global ocean issues such as climate change, marine debris, dead zones, marine biodiversity loss, illegal fishing, and overfishing, it is important to establish eff ective regulations, build the capacity of practitioners, and leverage the knowledge and experience of experts. In addition, the use of ocean observations and information that support the conservation and sustainable use of the ocean is crucial. Based on information about marine ecosystems and various human activities, effective policies and regulations can be developed. Therefore, it is essential to collect and analyze di verse information related to ocean conservation and use it to support appropriate decisi on-making and planning.

This session aims to introduce cases that utilize ocean information and technology to address current ocean issues and challenges. Through specific examples from the Asian region, the importance of applying ocean information and technology will be emphasized, and the need for cooperation among countries and regions in ocean information and technology will be discussed.

#### K-MSP Session

In 2018, Korea established the "Marine Spatial Planning Act" and designated the entire sea area into nine designated use zones, including fishing activity protection zones, energy development zones, and marine environment and ecosystem management zones, based on the analysis results of marine spatial big data and consultations with stakeholders. By introducing the marine spatial suitability consultation system to review various usage and development plans in advance, a marine spatial management system was established. This integrated system of marine spatial management in Korea is considered a successful case of a local MSP, unlike the national-level MSP cases in European countries that are advanced in MSP. Currently, other countries in Asia, such as Bangladesh and Indonesia, are requesting cooperation on related regulations and technologies.

This session will introduce the background and current status of Korea's MSP (K-MSP) and provide detailed explanations of the data and related technologies applied during the establishment and implementation of MSP. Through this session, we aim to promote understanding of the MSP system and share knowledge and experience regarding the utilization of technology and information.

#### Plenary Session Objectives

- 1. To promote dialogue on the ocean and coastal issues in the Asian region.
- 2. To explore the role of ocean information in addressing regional issues.
- 3. To discuss detailed action plans to contribute to sustainable development in the Asian region.

#### **Target Audience**

The keynote session of the symposium is targeted to a diverse audience of up to 200 people, including government officials, research institutions, industry representatives, and local stakeholders. Participants may include senior representatives from international organizations, government ministers, policymakers, representatives from regional and local bodies, experts, researchers, students, and other local stakeholders.

#### Symposium Forum

The Symposium forum is designed as a platform for diverse communication among practi tioners, experts, and stakeholders in Asia and other countries on the use of ocean inform ation for various maritime and coastal issues. The main goal is to explore critical regional issues related to ocean and coastal spaces and coordinate with GEO Blue Planet working groups. Based on a review of the ocean and coastal issues in Asia and other countries, the forum will be organized around digital challenges and practical strategies. In addition, a space will be provided to discuss the detailed outcomes and follow-up actions of this annual symposium together.

#### Forum Objectives

- 1. To promote communication and collaboration within local communities regarding ocean and coastal issues.
- 2. To explore the role of ocean information in responding to ocean issues.
- 3. To discuss achievable outcomes for sustainable development in the Asian region and propose a new working group.

#### **Target Audience**

The Symposium forum is open to general participants throughout the Symposium. Partici pants include international organizations, regional organizations, experts, stakeholders, policymakers, and students in the Asia region.

#### Thematic Workshops

GEO Blue Planet plans to hold working group workshops by topic at this symposium to establish a network between practitioners, stakeholders, and ocean experts in the Asian region and countries. Eight ocean issues related to marine litter, coastal erosion, eutrophi cation, fisheries, oil spills, climate adaptation, and MSP will be covered in the workshops.

In each workshop, participants will be able to share GEO Blue Planet working group objec tives and details and participate in identifying the information necessary to address natio nal and regional ocean issues. Additionally, workshop participants will discuss the potent ial for working group support and collaboration, cooperation directions, and inter-working group interoperability for regional issues.

#### Workshop Objectives

- 1. To provide insight into the needs of stakeholders for responding to ocean issues.
- 2. To provide enhancement of understanding and knowledge for stakeholders in the Asian region.
- 3. To collect feedback from stakeholders on the potential for collaboration between the Asian region/nations and working groups.

#### **Target Audience**

GEO Blue Planet's thematic workshops will be conducted in parallel with side events and should attract the interest of various stakeholders who want to use the ocean and coastal information to support decision-making in the Asian region. These workshops are open to regional experts, NGOs, fisheries stakeholders, as well as public officials, research ins titutions, and students from local communities. In this session, practical managers of coa stal education in each country of the PEMSEA regional collaboration mechanism for marin e environmental management will participate.

#### Side Events

The symposium side events will be organized by related R&D project teams, academic or ganizations, and relevant institutions that are the target audience of the symposium. Thr ough these side events, the symposium's main topics and agendas related to ocean issues will be discussed, and they will serve as a means to encourage active participation from diverse groups.

#### Side Event Objectives

- 1. To discuss current issues related to sustainable oceans and coasts
- 2. To gain insights into mutual understanding and utilization of various ocean issues
- 3. To promote dialogue and collaboration among multiple stakeholders

#### **Target Audience**

The symposium side events will be held in parallel with the thematic workshops and are open to all symposium participants. Participants may include policymakers, researchers, stakeholders, local organizations, and anyone interested in the agenda and content of the side events.

# **Symposium Programme**

#### **6th GEO Blue Planet Symposium 2023**

(Seoul, S. Korea | 31st Oct – 02nd Nov)

Day 01 (31 <sup>st</sup> Oct)					
8:30-9:30	Registration				
	Opening ceremony Facilitator: Sang-Hyeok Lee (KMI)		(Location: 2F Grand Ballroom)		
	9:30-9:40	Jong-Deog KIM (KMI President)			
9:30-10:00	9:40-9:45	Woonyul Oh (KIMST President)			
	9:45-9:50	*Paul DiGiacomo (GEO Blue Planet Co-Chair   NOAA Divis	sion Chief) *Video Presentation		
	9:50-10:00	"Introduction to GEO Blue Planet and the Symposium" Sung-Jin Cho (GEO Blue Planet Asia Secretariat   KMI)			
10:00-10:10	Group Photo				
10:10-10:30	Coffee Break				
	Keynote Pres	sentations	(Location: 2F Grand Ballroom)		
10:30-11:30	10:30-11:00	"Issues and Challenges for Blue Economy" Young Tae Chang (Professor Emeritus, Inha University)			
	11:00-11:30	"State of Ocean and Coasts in the EAS region: challenge. Aimee Gonzales (Executive Director, PEMSEA)	s and opportunities"		
	Plenary session I: Ocean and Coastal Challenges and Priorities in Asia and Pacific Region.  (Location: 2F Grand Ballroom) Session Co-chair: Aimee Gonzales (PEMSEA) & Rory Scarrott (University College Cork)				
	11:30-11:35	Welcome from Moderator			
	11:35-11:45	"Towards Roadmap 2030: Marine Challenges and Priorit Mahesh Pradhan (Coordinator, COBSEA)	ies for the Asia Pacific region"		
	11:45-11:50	"GEO Blue Planet Opportunities" Emily Smail (GEO Blue Planet US Secretariat   NOAA)			
11:30- 12:30	11:50-11:55	Facing realities: A sense-check- Open for Comments			
	11:55-12:10	"Focusing on People: The importance of considering region for technology uptake" Andiswa Mlisa (The Pacific Community)	ional socio-economic contexts		
	12:10-12:30	Panel and audience deep dive Additional panelists: Suk Jae Kwon (KIOST) Laura David (UP Marine Science Institute) Yegor Volovik (Secretary Director, NOWPAP)			
12:30- 14:00					

Day 01 (31 <sup>st</sup> Oct)						
	Plenary session II: Digital Solutions for Sustainable Oceans  Session Co-chairs: Andiswa Mlisa (The Pacific Community) & Piotr Zaborowski, (Open Geospatial Consortium)					
14:00- 15:30	14:00-14:10	Introductory remarks Andiswa Mlisa (The Pacific Community) & Piotr Zabrowski (Open Geospatial Consortium)				
	14:10-14:20	"Enhancing User Experience in the Western Pacific and Marginal Seas of South and East Asia through the Digital Twin Ocean" Ryo Furue (JAMSTEC)				
	14:20-14:30	"New Trends of Reality Tech in Ocean: XR, Digital Twin and the Metaverse" David Kim (CEO, Samwoo Immersion Co., Ltd.)				
	14:30-14:40	"Coast Big-Data Platform: Discovering New Marine Industries w/ Bigdata" Chol Young Lee (Director of Marine Bigdata·Al Center, KIOST)				
	14:40-14:50	"The Development of Electronic Monitoring in the Western and Central Pacific Long line Fisheries" Leontine Baje (The Pacific Community)				
	14:50-15:30	Panel Discussion: Opportunities, Challenges and Future Trends Presented by Digital Solutions for Users.				
15:30-16:00	) Break					
	Plenary session III: Introduction to K-MSP Session Chair: Jungho Nam (KMI)  (Location: 2F Grand Ballroom)					
	16:00-16:10	Session Introduction				
16:00-17:30	16:10-16:25	"Marine Spatial Planning of the Republic of Korea" Hee-Jung Choi (KMI)				
	16:25-16:40	"Marine Spatial Assessment of the Republic of Korea" Myoung Won Kim (GeoSR Inc.)				
	16:40-17:30	Panel Discussion Panelists: Yegor Volovik (Secretary Director, NOWPAP) Dong-Oh Cho (Senior Policy Consultant, KMI) Jeong-Kyu Yoo (Director of Marine Spatial Planning, KOEM)				
18:00-20:00	Dinner & 3 mi	nutes for melting pot.				

Day 2 (1st Nov)						
	Workshop 1: Marine Litter (Location: 2F East Palace)	Workshop 2: Satellite Derived Bathymetry (Location: 2F West Palace)	PEMSEA Learning Exchange Program: Session I (Location: 2F Jewel Room)			
9:00-10:30	Chair: Audrey Hasson (Mercator Ocean Intl.) & Sunwook Hong (OSEAN)  Speakers: Young Nam Kim (KOEM) Jong Soo Lee (OSEAN) Audrey Hasson (Mercator Ocean Intl.) *Noriko Tamiya-Hase	Chair: Nashwaan Matheen (MSRO)  Speakers: Nashwaan Matheen (MSRO) Andiswa Mlisa (The Pacific Community)  Panelist: Jongkuk Choi (KIOST)	Session I Sustainable Development Strategy for the Seas of East Asia : Roadmap to 2030  Speaker: Nancy Bermas, PEMSEA Resource Facility			
	(Ministry of Environment Japan)  *Video Presentation  Panelist:  Yoon Jung Lee (KMI)					
10:30-11:00	Break					
	Workshop 3: Fisheries (Location: 2F East Palace)	KIOST Session:  Data Centers in Coast Big -Data Platform  (Loca tion: 2F West Palace)	PEMSEA Learning Exchange Program: Session II (Location: 2F Jewel Room)			
11:00-12:30	Chair: Nikelene Mclean (University of Maryland) Speakers:	Chair: Chol Young Lee (KIOST)	Session II Sharing Sessions 1. ICM and Sustainable Coastal			
	*A Gopalakrishnan (Central Marine Fisheries Institute, India)  *Video Presentation Sukguen Jung (Jeju National University) Jaeyoon Park (Global Fishing Watch)	Speakers: Woo Ram Kim (Haebomdata Inc.) Jin Il Song (Inha University Research and Business Foundation) Chan-Yeong Oh (OCEANIC Co., Ltd.) Ho-Seung Jung (OSEAN)	Development Approaches  2. Biodiversity and Habitat Management  3. Role of Learning Institutions in Biodiversity Conservation and Management  Speakers: PNLC members			
	Additional Panelists: Dong-Hun Go (KMI) Manasa Babitu (The Pacific Community)	Lukas Kim (NSONESOFT Co., Ltd.)				
12:30-14:00						
14:00-17:30	Poster Session		(Location: Jewel Room)			
14:00-15:30	Workshop 4: Marine Spatial Planning Chair: Daeseok Kang (Pukyung National University)  Speakers: Jungho Nam (KMI) Shenghui Li (Guangdong Ocean University) Sung-Jin Cho (KMI)  Additional Panelists: Jong-Joo Yoon (Chungnam Institute) Andiswa Mlisa (The Pacific Community)					
15:30-16:00	Mahesh Pradhan (Coordinator, COBSEA)  Break					
16:00-17:30	Workshop 5: Data Needs for National Adaptation Planning (Location: 2F Ballroom)  Co-Chairs: Joy Chakrabartty (NOAA) & David Cabana (GERICS)  Speakers: Laura David (UP Marine Science Institute) Hak Soo Lim (KIOST) Soo-Min Kim (GeoSR Inc.)					
	Additional Panelists: In-Seong Han (National Institute	of Fisheries Science, Korea)				

Day 3 (2nd Nov)					
	Symposium Forum Session I: Digital Challenges and Activities in the Asia-Pacific Region (Location: 19F Namsan Room) Co-Chairs: Emily Smail (NOAA) & Mahesh Pradhan (COBSEA)				
9:00-10:30	9:00-9:10	Session Introduction			
	9:10-9:55	Speakers: Han San Park (MTCRC) Johnny Ching (De La Salle University) Hyunsoo Hur (Geostory Inc.) Emily Smail (NOAA)			
	9:55-10:30	Panel Discussion Additional Panelists: Andiswa Mlisa (The Pacific Community) Piotr Zabrowski (Open Geospatial Consortium) Nashwaan Matheen (MSRO)			
10:30-11:00	Coffee Break				
	Symposium Forum Session II: Summary of 6 <sup>th</sup> GEO Blue Planet Symposium and the way forward (Location: 19F Namsan Room)  Chair: Jungho Nam (KMI)				
	11:00-11:10	Overview of Current Working Group Activities: Audrey Hasson (Mercator Ocean Intl.)			
11:00-12:30	11:10-11:20	Summary of 5 <sup>th</sup> GEO Blue Planet Symposium: Nikelene Mclean (University of Maryland)			
	11:20-11:30	Summary of Key Highlights from Plenary Sessions: Joy Chakrabarrty (NOAA)			
	11:30-11:40	Summary of Key Highlights from Thematic Workshops: Nikelene Mclean (University of Maryland)			
	11:40-11:50	Operational Direction of GEO Blue Planet in Asia: Sang-Hyeok Lee (KMI)			
	11:50-12:20	Open Discussion			
	12:20-12:30	Concluding Remarks: Sung-Jin Cho (KMI)			
12:30-14:00 Lunch					

### Contents

I. Opening Ceremony	14
II. Keynote Presentations	26
III. Plenary session I: Ocean and Coastal Challenges and Priorities in	n Asia
and Pacific Region	65
IV. Plenary session II: Digital Solutions for Sustainable Oceans	90
V. Plenary session III: Introduction to K-MSP	152
VI. Appendix	181

13

# **Opening Ceremony**

#### 개 회 사

안녕하십니까? 한국해양수산개발원장 김종덕입니다.

「제6차 GEO Blue Planet 해양프로그램 심포지엄」에 참석해 주신 여러분께 진심으로 감사드립니다. 먼저 바쁜 일정에도 불구하고 심포지엄 준비에 큰 도움을 주신 해양수산과학기술진흥원 오운열 원장 님께 깊이 감사드립니다.

아울러 기조발표를 맡아주신 인하대학교 장영태 명예교수님과 PEMSEA(펨시)의 에이미 곤잘레스 (Aimee T. Gonzales) 사무국장님과 발표와 토론에 참여해 주신 모든 국내외 전문가들께도 특별한 감사의 말씀을 드립니다.

내외 귀빈 여러분,

우리는 해양이 인류 문명과 경제활동에 밀접하게 연관되어 있다는 사실을 잘 알고 있습니다. UN(2017)에 따르면, 해양 기반 경제규모는 약 3조 달러로 추정되고, 세계 인구의 37%가 해양에 의존해서 살아가고 있습니다. 그리고, 전 세계인들은 바다를 통해 80%가 넘는 화물을 주고받고 있으며, 바다 밑에 설치된 해저케이블을 통해 99%의 데이터를 주고받습니다. 바다는 지구의 심장이자 혈관으로 인류문명을 지켜왔으며 앞으로도 그 역할은 변하지 않을 것입니다.

하지만 기후위기는 곧 해양위기라는 말이 나오고 있습니다. 또한 해양의 환경오염과 생태계 파괴, 바다생물 서식지 감소 등 환경.생태적 가치가 크게 훼손되고 있습니다. 우리가 좀 더 데이터에 기반 한치밀한 해양관리, 과학에 기반 한 해양관리에 나서야 하는 이유입니다.

이렇게 점점 복잡해지고 다양해지는 해양의 문제의 과학적 솔루션 개발을 위해, 전 세계 정부기관, 대학·연구기관, 시민사회 등이 모여 GEO 산하에 GEO Blue Planet이라는 국제프로그램을 마련했습니다. GEO Blue Planet은 개방적.지속적 해양 데이터의 공유와 인프라 확충을 통한 해양 솔루션 개발을 목표로 합니다.

KMI는 2021년 7월 해양과학 기반의 해양문제 해결을 위한 국제사회 거버넌스에 동참하기 위해 북미지역, 유럽연합에 이어 세 번째로 아시아 지역사무국을 설립했습니다.

내외 귀빈 여러분.

현재 해양에서뿐만 아니라 우주로부터 수많은 해양데이터가 빠르게 생산되고 있으나, 해양공간의 합리적 이용과 해양환경관리 등을 위한 해양정책에 활용되는 비율은 낮은 상태입니다. 따라서 해양의지속가능한 발전을 위해 해양데이터를 환경·사회·경제 현안과 효과적으로 연계해 디지털 솔루션이 제시되어야 한다고 생각합니다.

이런 취지에서 「디지털 기반 지속가능한 해양관리」라는 주제로 열리는 이번 심포지엄은 매우 의미가 있습니다. 오늘 심포지엄에서 전 세계 해양데이터 생산.활용 여건을 공유하고, 특히, 아시아 지역의 지 속가능한 해양을 위해 해양데이터의 활용방안이 심도있게 논의될 것으로 기대합니다. 오늘 발표와 토 론을 통해 제시될 창의적인 의견이 해양의 지속가능성 확보를 위한 든든한 초석이 되기를 희망합니다. 귀빈 여러분,

한국해양수산개발원은 앞으로 국내외 유관기관과 긴밀한 협력관계를 통해 해양의 지속가능성을 위한 정책을 개발하는데 지속적으로 노력할 것입니다. 특히 오늘 심포지엄을 계기로 디지털 기반 지속가능 한 해양관리체제를 구축하도록 노력하겠습니다.

오늘 이 자리를 함께 해주신 모든 분들과 행사를 후원을 해주신 관련 민간기업 및 연구기관에 다시 한번 깊은 감사를 드립니다. 특히 한국을 방문해 주신 해외 전문가 분들을 진심으로 환영하며, 소중한 시간이 되길 바랍니다.

감사합니다.

2023. 10. 31. 한국해양수산개발원 원장 김 종 덕

#### Opening remarks

This is Kim Jong-Deog, President of the KMI (Korea Maritime Institute). I sincerely appreciate everyone who attended the 6th GEO Blue Planet Symposium.

A special thanks goes to Oh Woonyul, President of the KIMST (Korea Institute of Marine Science & Technology Promotion) for a significant assistance in organizing the symposium, despite a busy schedule.

I also want to thank Professor Chang Young-Tae, Honorary Professor at Inha University, and Aimee T. Gonzales, and the Executive Director of the PEMSEA (Partnerships in Environmental Management for the Seas of East Asia) who delivered the keynote address. I also express my gratitude to Dr. Yegor Volovik, the Secretary Director of NOWPAP, Mr. Mahesh Pradhan, the Coordinator of COBSEA, and all local and international experts who participated in presentations and discussions.

Ladies and gentlemen,

We are well aware of the fact that the ocean is closely intertwined with human civilization and economic activities. According to the UN (2017), the ocean-based economy is estimated to be around 3 trillion dollars, and 37% of the world's population depends on the ocean for their livelihoods. Moreover, people worldwide exchange over 80% of goods through the sea, and undersea cables, laid beneath the ocean floor, facilitate the exchange of 99% of global data.

The ocean, serving as the heart and circulatory system of the Earth, has safeguarded human civilization, and its role will remain pivotal in the future.

However, there is a growing acknowledgment that the climate crisis translates into an imminent ocean crisis. Furthermore, environmental pollution, ecosystem degradation, and the reduction of marine habitats are significantly compromising the environmental and ecological values of the ocean. This is why we need to advance into more data-driven and scientifically based ocean management to address these pressing issues and challenges.

To address the increasingly complex and diverse challenges that the ocean faces, the governments, universities, research institutions, civil society, and other stakeholders worldwide have come together under the auspices of GEO to establish the international program known as "GEO Blue Planet." GEO Blue Planet aims to develop scientific solutions for the ocean problems by promoting the open and continuous sharing of ocean data and enhancing infrastructure.

17

In July 2021, following engagements in the North American region and the European Union, KMI established its third regional office in Asia to actively participate in the international governance for addressing ocean-related issues based on marine science.

#### Ladies and gentlemen,

Currently, a vast amount of ocean data is rapidly generated not only from the ocean itself but also from space. However, the proportion of this data utilized in ocean policies, such as marine spatial planning and ocean environmental management, remains low. Therefore, I believe that proposing digital solutions that effectively connect ocean data with environmental, social, and economic issues is essential to achieve sustainable development in the ocean.

This is why the symposium themed "Digital Solutions for Sustainable Oceans" is of significant importance. Today, we anticipate sharing global conditions of ocean data production and utilization, with a special focus on discussing in-depth strategies for the sustainable use of ocean data, particularly in the Asian region. We hope that the creative insights presented in today's presentations and discussions will serve as robust cornerstones for securing the sustainability of the ocean.

#### Distinguished guest,

The KMI will continue its efforts to develop policies for the sustainability of the ocean through close collaboration with relevant local and international organizations. In particular, on the occasion of today's symposium, we will strive to establish a digital-based sustainable ocean management system.

I would like to express deep gratitude to everyone who joined us today and extend sincere thanks to the private companies and research institutions that sponsored this event. We extend a sincere welcome to the foreign experts who came to Korea, and we hope your time here proves to be valuable.

Thank you.

31 October 2023 President, Korea Maritime Institute Jong-Deog KIM

#### 축 사

여러분 안녕하십니까? 반갑습니다. 해양수산과학기술진흥원 원장 오운열입니다.

벌써 6번째를 맞이하는 '지오 블루플래닛 심포지엄 (GEO Blue Planet Sympoisium)'의 개최를 진심으로 축하드립니다.

오늘 뜻깊은 행사를 준비해 주신 김종덕 한국해양수산개발원장님께 감사드리며, 이 자리를 빛내기 위해 함께 자리하여 주신 분들, 전 KMI 원장님이시자 현재 인하대학교 교수님이신 장영태 교수님, PEMSEA의 사무국장이신 Ms. Aimee Gonzales, NOWPAP의 사무국장이신 Dr. Yegor Volovik,COBSEA의 사무국장이신 Mr. Mahesh Pradhan, 한분 한분 언급드리기 어렵지만 그 외바쁘신 일정에도 불구하고 자리를 빛내주신 모든 내외 귀빈 여러분, 감사합니다.

이 자리에 참석해 주신 해양수산과학기술 공동체 멤버 여러분, 우리는 오늘, 해양 현안 대응을 위해 해양정책이 더욱 과학과 증거에 기반해야 한다는 당위적 명제에 공감하여 이 자리에 모였습니다.

과학기술 발전과 디지털화의 진전을 이룬 선진국들은 정책입안 과정에서 과학기술과 데이터를 활발히 활용해 나가고 있습니다. 그러나, 아직까지 지식인프라가 부족한 일부 도서국과 개발도상국들은 과학기반 정책을 추진하는데 있어 어려운 점이 있는 것도 사실입니다. 하지만 바다는 월경성 속성을 가지고 있습니다. 어느 한 국가의 노력만으로는 지속가능한 바다를 이루는 것이 불가능하다는 점을이 자리에 함께하신 여러분들과 공유하고 싶습니다.

국제사회와 지역사회에서 국가간 협력이 중요한 이유가 여기에 있고, UN이 2030년까지를 해양과학기술의 국제협력을 위한 "Ocean Decade"로 선언하여 "The Science we need for the ocean we want"라는 슬로건 아래 국제협력 증진에 총력을 기울이는 이유 또한 여기에 있는 것으로 알고 있습니다.

그런 의미에서, 이번 심포지엄에서 "디지털 기반 지속가능한 해양관리"를 논의하고,아시아 지역의 국제협력과 전문가 네트워크를 강화하는 것은 국제사회가 주도하는 전 지구적 노력에 부합하는 매우 뜻 깊은 자리라고 생각합니다.

한국 정부는 과학기술 기반의 해양정책 수립을 위해 2006년, 해양수산과학기술진흥원을 설 립하였습니다. 우리 해양수산과학기술진흥원은 해양수산 분야 과학기술 현안을 정책에 반영 시키고, 연구개발 기획과 더불어 연구 성과를 확산시키기 위해 노력해 왔습니다.

2006년, 대한민국의 해양수산 예산 가운데 약 55%가 항만 건설에 투입된 적이 있었습니다. 당시 R&D 예산의 비중은 5.2%에 불과했습니다. 17년이 지난 지금, R&D 예산 비중은 14.9%로 성장했습니다. 이는, 해양과학기술을 통해 해양의 전지구적 문제를 해결하고 해양국가 비전을 달성한다는 의지의 표현입니다.

19

해양수산과학기술진흥원은 친환경 선박, 블루카본 기술개발 등 탄소중립을 선도하고, 자율운항선박, 디지털 해상교통물류, 데이터 기반 수산기술 개발 등 디지털 전환을 이끌기 위한 연구개발에 매진하고 있습니다. 또한, 연안재해 대응, 해양과학영토 확대, 수산업의 신성장 동력 도약 등 해양수산분야 위기대응을 위해 끊임없는 연구개발을 추진하고 있습니다.

이에 더불어, 우리 해양수산과학기술진흥원은 국제협력을 통해 개도국을 지원하는 업무도 수행해 왔습니다. 인도네시아, 칠레 등 신남방 국가에 협력 거점을 마련하고, 네트워크 기반을 구축하여 해양쓰레기, 블루카본, 스마트양식 등 공동협력 아젠다를 발굴하여 연구를 지원해 왔습니다. 그리고 올해 해양분야 위기 대응에 더욱 앞장서고자 유네스코 IOC가 발의한 'UN 해양과학 10개년 계획' 이행을 위한 신규사업도 새롭게 추진하였습니다.

존경하는 내외 귀빈 여러분,

더욱 심각해지는 기후위기를 막을 수 있는 열쇠는 과학기술에 있으며, 재차 강조하지만 이제는 어느때보다 국가, 지역, 국제사회가 소통하고 협력해야 할 때입니다.

오늘 심포지엄을 통해 "디지털 기반 지속가능한 해양관리"에 대한 심도 있는 토론이 이루어지길 바라며, 오늘 여러 전문가 분들이 주신 좋은 의견들이 우리나라 해양정책에 기여할 수 있도록 돕겠습니다. 다시 한번, 제6회 지오 블루플래닛 심포지엄 개최를 축하드리며, 참석하신 모든 분들의 건강과 행복을 기원합니다.

감사합니다.

2023. 10. 31. 해양수산과학기술진흥원 원장 오 운 열

#### Congratulatory remarks

Hello everyone? Nice to meet you.

My name is Woonyul Oh, I am President of the KIMST (Korea Institute of Marine Science and Technology Promotion).

I sincerely congratulate the GEO Blue Planet Symposium, which gathers for the 6th time this year.

I would like to thank Kim Jong-Deog, President of the Korea Maritime Institute (KMI), for preparing today's meaningful event, as well as those who have joined us to bring light to this occasion, prof. Yong Tae Chang, former President of KMI and now Professor at Inha University, Ms. Aimee Gonzales, the Executive Director of PEMSEA, Dr. Yegor Volovik, the Secretary Director of NOWPAP, Mr. Mahesh Pradhan, the Coordinator of COBSEA. It is impossible to mention each and every person, but I would like to thank all the distinguished guests, both local and foreign, for coming despite their busy schedules.

Dear members of the marine and fisheries science and technology community who attended this event!

Today, We are gathered here because we agree with the imperative that, to respond to current ocean issues, the ocean policy should be more based on science and evidence.

Developed countries that have made progress in scientific and technological development and digitalization are actively utilizing science, technology, and data in the policy-making process. However, it is true that some island and developing countries that still lack knowledge infrastructure face difficulties in promoting science-based policies. However, the sea has transboundary properties. I would like to show all of you here that it is impossible to get a sustainable ocean through the efforts of any one country alone.

This is why cooperation between countries is important in the international and local communities. I understand that this is also the reason why the UN has declared the period until 2030 as the "Ocean Decade" for international cooperation in ocean science and technology and is making every effort to promote international cooperation under the slogan "The Science we need for the ocean we want."

In that sense, I believe that discussing "Digital Solutions for Sustainable Oceans" and strengthening international cooperation and expert networks in the Asian region during this symposium is a very important, and is in line with global efforts led by the international community.

The Korean government established KIMST in 2006 to establish ocean policies based on science and technology. The KIMST has strived to reflect current science and technology issues in the marine and fisheries field into policies and to spread research results along with research and development planning.

In 2006, approximately 55% of Korea's marine and fisheries budget went to port construction. At that time, the R&D budget was only 5.2%. Now, 17 years later, the R&D budget's share has grown to 14.9%. This is an expression of our will to solve global ocean problems and achieve the vision of a ocean nation through ocean science and technology.

The KIMST is committed to research and development to lead carbon neutrality, such as the development of eco-friendly ships and blue carbon technology, and to lead digital transformation, such as Maritime Autonomous Surface Ship(MASS), digital maritime transportation logistics, and data-based fisheries technology development. In addition, we are continuously pursuing research and development to respond to crises in the marine and fisheries sector, such as responding to coastal disasters, expanding the territory of marine science, and leapfrogging new growth engines in the fisheries industry.

In addition, the KIMST has also been carrying out work to support developing countries through international cooperation. We have established cooperation bases in southern countries such as Indonesia and Chile, established a network foundation, and supported research by discovering joint cooperation agendas such as marine litter, blue carbon, and smart aquaculture. This year, in order to take the lead in responding to crises in the marine sector, we also promoted a new project to implement the 'UN Decade of Ocean Science for Sustainable Development(UN Decade)' proposed by Intergovernmental Oceanographic Commission of UNESCO.

#### Distinguished guests,

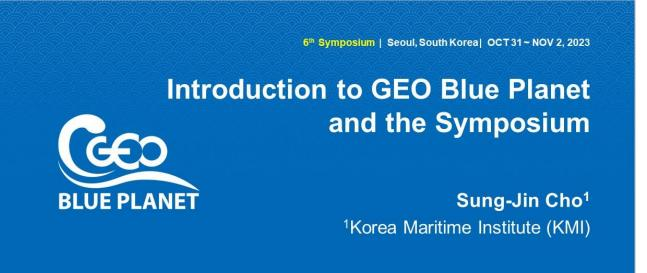
The key to preventing the climate crisis from becoming more serious lies in science and technology. I emphasize again that now, more than ever, it is the time for countries, regions, and international community to communicate and cooperate.

We hope that today's symposium will lead to in-depth discussions on "Digital Solutions for Sustainable Oceans" and that the good opinions provided by various experts today will help contribute to our country's ocean policy. Once again, we congratulate you on holding the 6th GEO Blue Planet Symposium, and we wish good health and happiness to all who attended.

Thank you.

31 October 2023

President, Korea Institute of Marine Science and Technology Promotion Woonyul Oh



#### **GEO Initiative - GEO Blue Planet**

#### Purpose

- · Enhancing synergy through the integration of coastal and ocean observation programs,
- promoting stakeholder participation and collaboration,
- · and raising awareness of the societal benefits of ocean observation data in policy decision-making.

#### Role

 BRIDGING THE GAP between ocean and coastal observational data and societal needs to deliver actionable information

#### Co-chairs

· Dr. Paul DiGiacomo (Chief of SOCD, NOAA) & Dr. Pierre-Yves Le Traon (Mercator Ocean Intl.)

#### Governance

· Comprised of an Executive/Operational Committee, Advisory Committee, and Secretariat.



#### **GEO Initiative - GEO Blue Planet**


#### Secretariat

- (Founded in 2012) North American Office by NOAA & University of Maryland
- (2019) European Office by Mercator Ocean Intl.
- (2021) Asian Office by Korea Maritime Institute









#### Partners

 Over 90 public and private sector institutions, including NOAA, EC, UNESCO-IOC, JAMSTEC, WWF, POGO, and others.











#### **GEO Initiative - GEO Blue Planet**

#### Ongoing Initiatives

- Operation of a Marine Litter Monitoring Platform
- · Establishment of a Network of Oceanic Institutions
- · Support for the UN Ocean Science Program
- · Early Warning Systems for Disasters and Flooding
- · Monitoring of Ocean Sustainable Development Goals (SDGs)

#### Working Groups (WGs)

- Addressing coastal and marine issues and enhance stakeholder capacity.
- Issues including climate change, coastal erosion, marine litter, eutrophication, and illegal fishing, among others.

#### Linking Ocean and Coastal Information with Society



#### GEO Blue Planet 6th Symposium

#### Background

- · organizing an annual symposium to enhance collaboration among regional offices,
- · foster connections with stakeholders and local communities,
- · and gather feedback on the operations and activities of regional offices.

#### History


- 1st (2012, Sao Paulo, Brazil) ➤ 2nd (2015, Cairns, Australia) ➤ 3rd (2017, Maryland, USA)
   4th (2018, Toulouse, France) ➤ 5th (2022, Accra, Ghana)
- Objective: "Digital Solutions for Sustainable Oceans"
  - · Sharing the achievements of WGs and building a network of experts in the Asian
  - · Proposing a new WG with the theme of 'Digital MSP'
- Organized by:







First Symposium in Asia!



# **Keynote Presentations**

Prof. Young-Tae (YT) Chang

# Inha University, Republic of Korea

Prof. Young-Tae (YT) Chang is Professor Emeritus at Graduate School of Logistics at Inha University in Incheon, Korea. YT worked for the Korea Ocean Institute of Science and Technology and the Korea Maritime Institute for twenty years including two years' presidency at KMI. While conducting 72 national and international projects, YT has published 8 books and over 90 journal papers. He is PhD and MA in Business Administration at Yonsei University, MSc in Port and Shipping Administration at World Maritime University in Sweden and BSc in Veterinary Medicine at Seoul National University.

Ms. Aimee T. Gonzales

Executive Director, PEMSEA Resource Facility



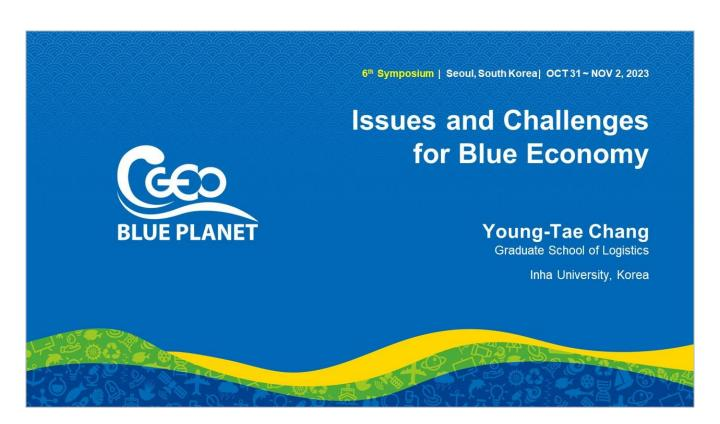
Aimee T, Gonzales is the Executive Director of the Partnerships in Environmental Management for the Seas of East Asia (PEMSEA), a regional coordinating mechanism specializing in ocean governance in the East Asian Seas.

Prior to joining PEMSEA, she worked with WWF International on promoting coherence between trade and environment policies, marine ecosystem services valuation and fisheries subsidies reform.

Before then, she served as Head Executive Assistant to two Cabinet Secretaries of the Philippine Department of Environment and Natural Resources.

She holds a Masters in Environmental Assessment and Education from the London School of Economics and a Masters' Degree in Public Policy from the National University of Singapore.

Email: agonzales@pemsea.org



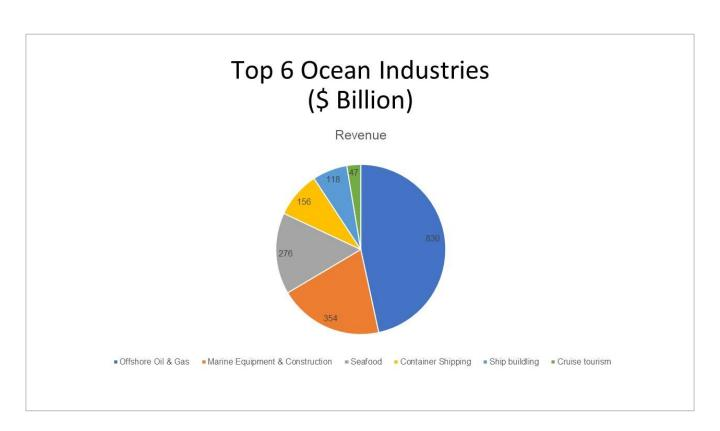
#### **Outline**

6th Symposium | Seoul, South Korea | OCT 31 ~ NOV 2, 2023

- Overview of Ocean Industries
- 2. Major Issues of Maritime Industries
- 3. Challenges and Responses

#### 1. Overview of Ocean Industries

- \$ 1.5 trillion value-added
- 3.5 7 % world GDP
- · 31 Million jobs
- Expected to increase to double size by 2030



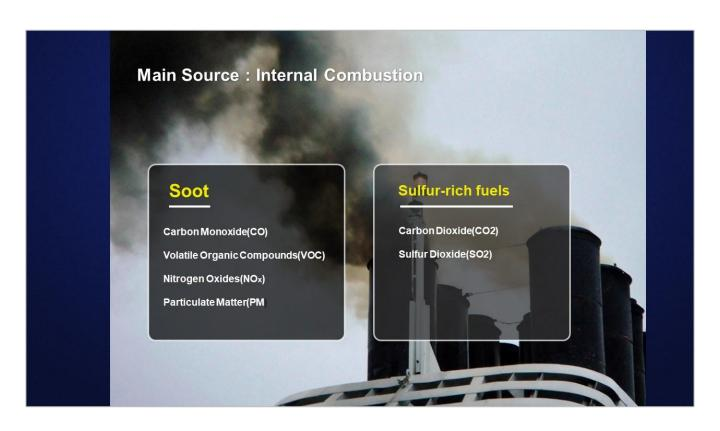
### Major Concerns of Ocean Industries

- Unsustainable Fisheries
  - > 3 times production increase vs. stock depletion since 1970s
  - > 20% IUU (Illegal, Unreported & Unregulated) fishing
  - > Sea food system will collapse by 2050
- Pollution
  - > Over 1 million tons plastics
  - > Deep sea pollution due to oil & gas, and mineral extraction

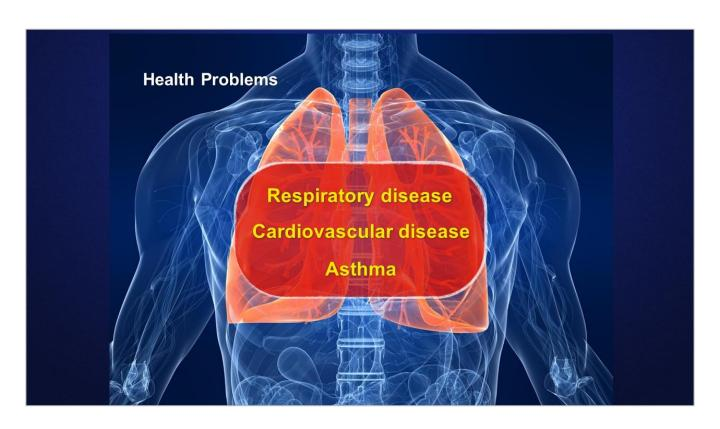
## 2. Major Issues of Maritime Industries

- Shipping: lynchpin of international trade
- 80 % of trade
- GHG 3% now, but 18% by 2050: 6 times

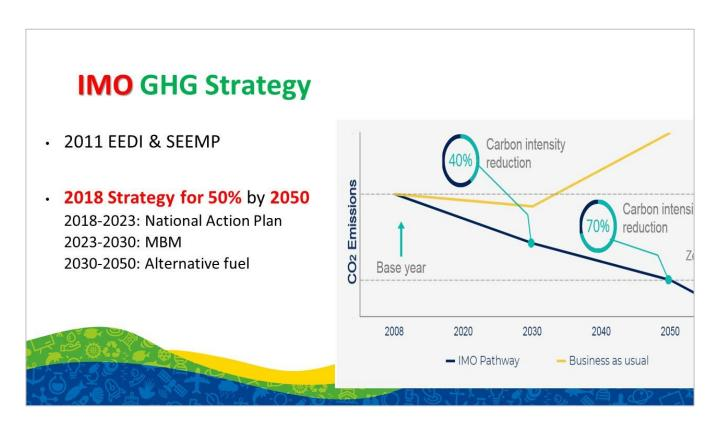







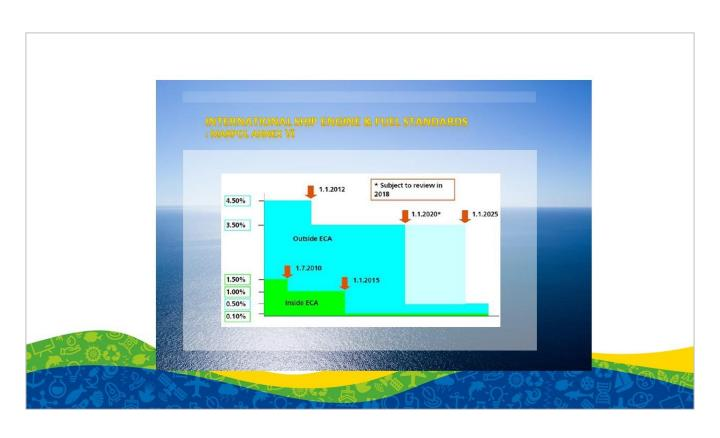














# IMO is too slow! Region can't wait!

- EU Fit for 55
- EU Carbon Border Adjustment Mechanism (CBAM): Oct. 1, 2023



Business risk for investment

· US Balastwater Management

# Can we trust Carbon Footprinting?

- Mapping
- Monitoring & Reduction
- Monitoring, Reporting & Verification (MRV)



# Industry Responses: Compliance strategy

Waste Heat Recovery





·Low sulfer fuel, biodiesel, LNG, etc. Electrification





- 27 countries
- 10,857 stores
- 2.3 million people
- 100,000 suppliers in 30 countries
- Handle 4 million TEUs
- \$ 567 billion revenue







- Facility: RE 100 by 2035 (currently 46%)
- Vehicles: Zero emission by 2040
- 1 Giga ton reduction of suppliers by 2030
- = 200 million cars GHG









# Industry-led **CCWG** (Clean Cargo WG)

- > 2004
- part of Biz Social Responsibility (BSR)
- Measuring & improving performance focus

# NGO-led SSI (Sustainable Shipping Initiative)

- > 2010
- Clean Shipping Index
- Collaboration & innovation focus

# Sustainable Financing

- 2005 EU ETS
- 2016 EU Commission Strategy
- 2016 Green Bond
- 2017 Task Force on Climate-related Financial Disclosure
- 2018 Action Plan
- 2018 EU & European Investment Bank Initiative
- 2018 Green Loan Principles
- 2019 Poseidon Principles
- 2019 Getting to Zero Coalition

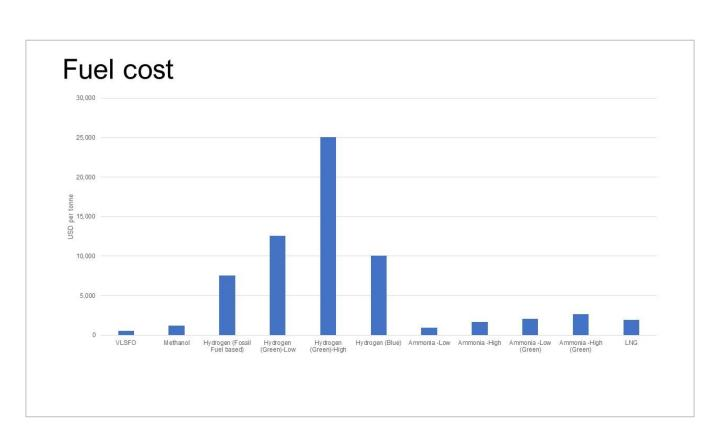
# **EU** Commission Strategy

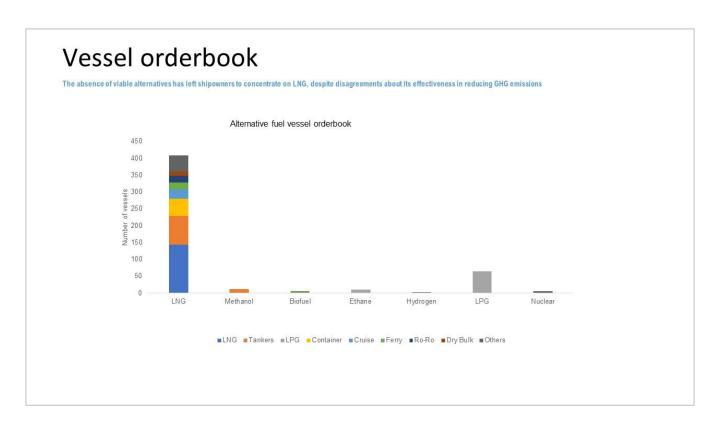
- G20 Green Finance Strategy Group
- High Level Expert Group on Sustainable Finance reforms financial system into "Sustainable"
- 2018 Action Plan: 1) climate change; 2) env. & social; 3) long-term finance
- 2030 EU GHG 40% than 1990 in transport sector
- 2050 Net Zero
- Annually EUR 180 billion till 2030

#### Certainty & Level-playing field: Pollution Heaven TEU (2011) Flags of Convenience 1.1145.804 Rotterdam Hamburg 8,792,296 **Dominate Maritime Freight** Belgium Antwerp 6,548,779 5.206,752 Germany Bremerhaven Vessels' countries of registration by total loading capacity O ECA Ports UK Felixstowe 3 400 000 in 2022 (million deadweight tons) Non ECA Ports Le havre 2,358,077 Capacity Share of the global total Saint Petersburg 1,931,382 Panama UK Southampton 1.540.000 15.9 % Sweden Gothenburg 867,100 15.2 % Poland Gdansk Marshall Island 289.8 13.2 % Poland Gdynia 480,142 Denmark Aarhus 447,000 Mong Kong 207.8 9.5 % 131.4 6.0 % Finland 397,286 Kotka 115.0 Finland Helsinki 383.000 5.2 % Finland 222,000 Malta 114.9 5.2 % Nethelands 203,084 Amsterdam 3.3 % Norway Oslo 201.893 Finland Hamina 115,388 The selected flags represent 74 percent of global shipping capacity. Copenhagen 150,000 Source: UNCTAD UK 150,000 statista 🔽 Nethelands Born 122.500 (cc) (ij) (=)


# Emissions reduction measures

Options available	Remark		
Alternative fuels	Results in a significant drop in CO <sub>2</sub> emission. However, he fuel has to be selected carefully, considering the emission of other gasses and well-to-wake emission. May require considerable modifications.		
Energy efficient technologies	Renewable energy sources, for example, wind assistance systems like kites, fixed sails, flettner rotors, solar panels.		
Engine power limitation	This is lowering of the engine power, resulting in a lower speed of the vessel.		
Energy saving devices	Propulsion optimisation or propulsion improving devices (PID) are propellers or rudder modifications like propeller Hi-FIN attachment, energy saving rudder with bulb fins, Becker Mewis duct, Propeller Boss Cap Fin (PBCF) etc.		
Propeller/hull cleaning	By removing the marine growth on the hull, the speed of the vessel increases.		
Engine optimisation	Variation of fuel injection time and pressure for more efficient combustion of fuel.		
Hull modification	Bulbous bow modification, air lubrication system (bubble technology) reduces the friction and therefore, increases the speed.		
Hull paints	Various paints are available to reduce marine growth on the hull which causes a reduction in speed.		
Shaft generator	Installation of this on the propeller shaft, generates electricity and reduces the need for auxiliary engines.		
Trim optimisation	For a given draft and speed, there is a trim which results in minimum resistance of the vessel through the water.		
Weather routing using digital twin	A combination of weather parameters are applied to the digital twin of the vessel to reduce the fuel consumption.		
New charterparty clauses	Slow steaming clause and virtual arrival clauses as well, as the Just In Time concept, allows the vessel to reduce speed and emission.		

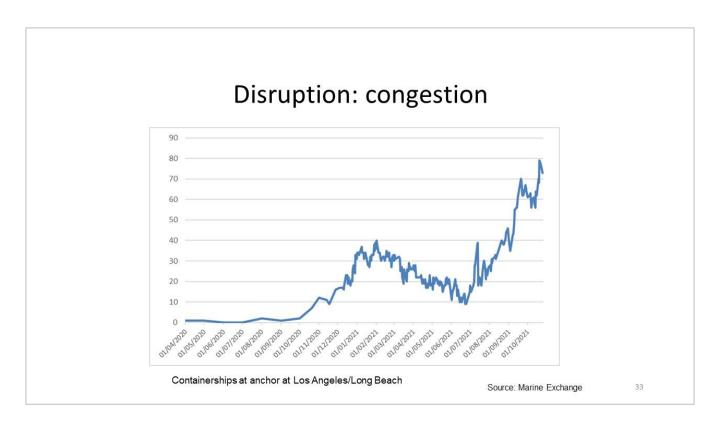


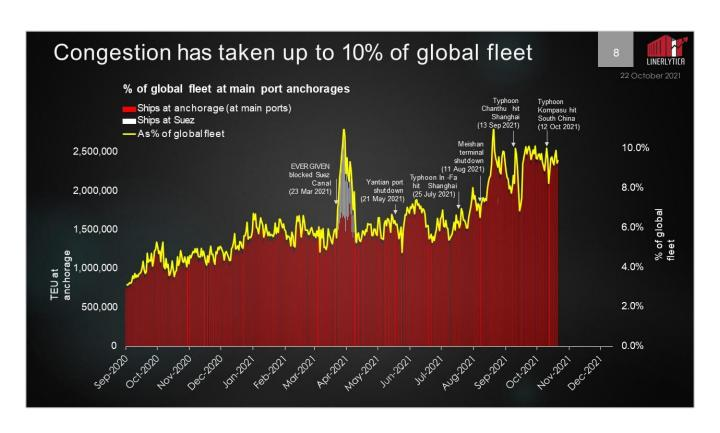


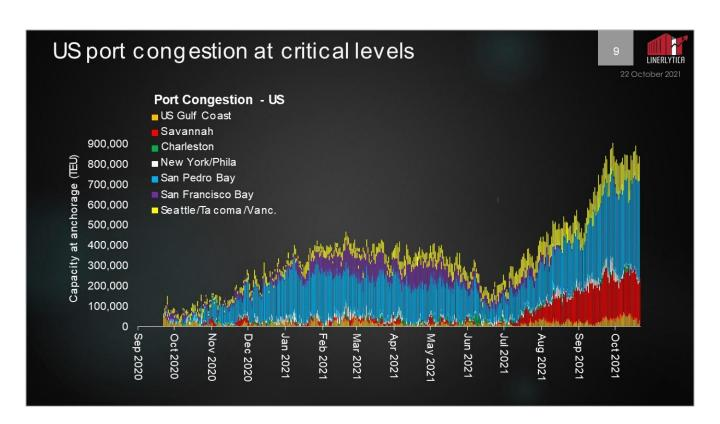


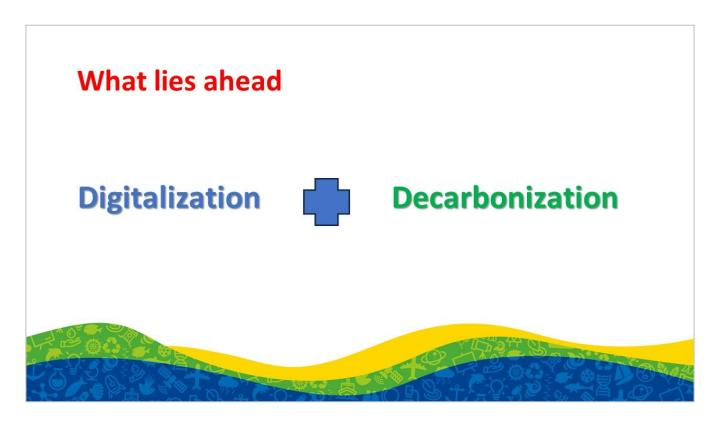




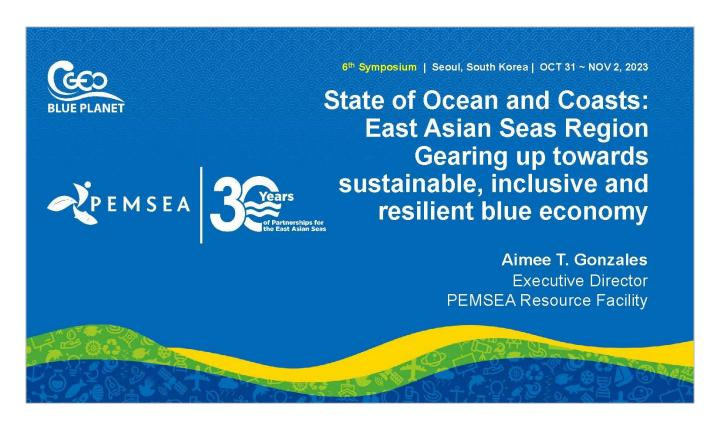














#### **Outline of Presentation**


- · Introduction to the East Asian Seas Region
- Regional socio-economic development outlook
- · Regional state of ocean and coasts-
  - objectives, process, results, lessons
- Opportunities for collaboration to transition to blue economy in the run up to 2030



# Regional economic outlook

(IMF, ADB, WB 2023)

- The economic outlook for Asia and the Pacific remains upbeat, with the region's developing economies expected to grow 4.7% in 2023, and 4.8% in 2024, but risks remain elevated.
- Risks of supply disruptions and wide-ranging effects of El Nino raises issue of food security
- Financial stability risks require continued vigilance in vulnerable economies as the era of easy money ends





vww.pemsea.org

# Regional socio-economic development trends – poverty remains and inequality is growing





- 316 M people live in extreme poverty
- 915 M people live below \$3.20/day
- · Income inequality has risen in several countries
- A host of development problems gender gaps, food insecurity, basic sanitation, safe drinking water — endanger stability and economic progress
- \$26.2 trillion investment needed between 2016– 2030 for infrastructure, growth, poverty eradication, and responding to climate change

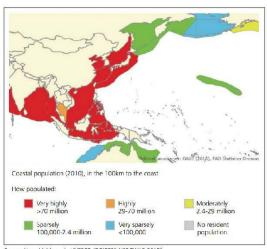




www.pemsea.org

# Regional socio-economic development trends – population is growing and rapidly urbanizing

- World population: 7.6 B in 2016, increasing to 8.6 B in 2030, to 9.8 B in 2050
- Asia is the second largest contributor to global population growth
- Share of urban population increased from 20% in the 1950s, to 50% in 2017, and further increasing to 58% in 2030
- Rapidly growing cities are complex to manage



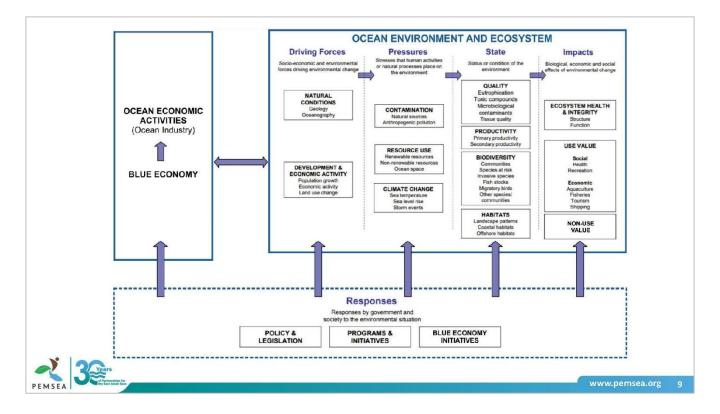
Source: Liana McManus in UNESCO-IOCIGEF/UNEP TW/NP, 2015f.

www.pemsea.org

6







# Objectives of the Regional Ocean and Coasts report with Blue economy theme

- show the **critical role and contribution of ocean economic activities and coastal and marine ecosystems** to national economies and welfare of the people in the EAS region
- · examine the benefits, costs, and impacts at the regional and national levels
- emphasize the values of ecosystem services, and the losses being incurred due to unsustainable practices
- assess the environmental damages and impacts of human activities
- show how natural hazards and climate change can affect blue economy development
- examine policies, and governance and supporting mechanisms to drive innovations and sustainability
- draw attention to investment and partnership opportunities



#### VALUE OF THE OCEAN



#### 75%

The ocean covers 75% of the Earth's surface, and

represents 99% of the living space on the planet by volume.



#### 50%

The ocean produces 50% of the air we breathe.



#### 30%

The ocean absorbs 30% of CO<sub>2</sub> produced by humans, buffering the impacts of global warming.

The ocean transports heat from the equator to the poles, regulating our climate and weather.



#### > 200 000

The ocean contains 200,000 identified species, but actual numbers may lie in the millions.



#### \$3 TRILLION

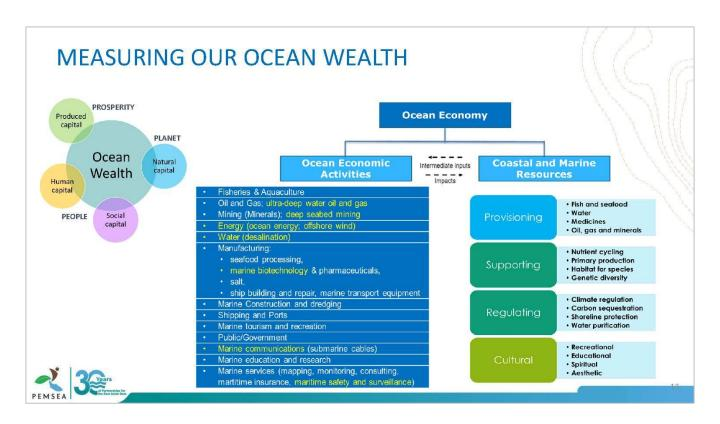
The market value of marine and coastal resources and industries is est. at \$3 trillion per year.

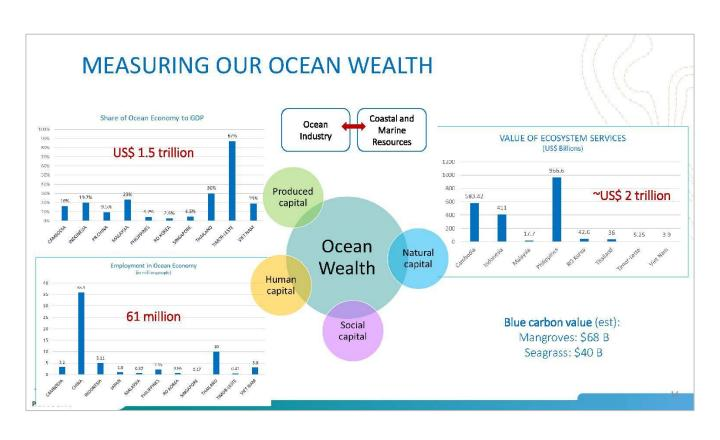
>3 billion people depend on marine and coastal biodiversity for their livelihood.











#### **OCEAN... UNDER STRESS** Overexploitation of resources: IUU fishing, illegal mining Habitat loss: degradation of coral reefs, seagrass, mangroves, mudflats Pollution from sewage, agricultural runoff, siltation, oil spills, Ocean acidification Coral bleaching plastics, marine debris Climate change: sea level rise, coastal erosion, ocean warming, coral bleaching, ocean acidification Multiple resource use conflicts



#### **BLUE ECONOMY**

"We understand the Blue Economy to be a practical oceanbased economic model using green infrastructure and technologies, innovative financing mechanisms, and proactive institutional arrangements for meeting the twin goals of protecting our oceans and coasts and enhancing their potential contribution to sustainable development, including improving human wellbeing, and reducing environmental risks and ecological scarcities."

Changwon Declaration 2012













54

## FISHERIES AND AQUACULTURE

#### Countries in EAS Region account for:

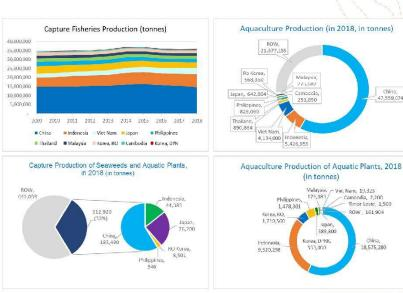
- · 63% of global fisheries and aquaculture
- 39% of world capture fisheries = \$35 B

Source of data: FAO

PEMSEA

• 73% of global aquaculture of







#### **FISH PORTS**



#### INDONESIA:

Fish Part Classes based on Technical and Operational Criteria Able to serve fishing vessels that conduct fishery activities in Indonesian waters, Exclusive Economic Zone (EEZ), and Partially landed fish for export There are fish loading and the open sess:

Has mooring cultilies for lishing vessels at least 60 GT,

A dock length of at least 300 m, with a pool depth of at least 100 m, with a pool depth of at least 100 miles of the least 100 miles of the least 100 miles or a total miles 30 miles of a least 100 miles or a total in partly of at each (1000 GT) and

Utilize and manage the land of at least 20 ha. unloading activities and marketing of fishery products averaging 50 lonnes per day, and there are fish processing there are fish processing industry and other supporting industries. Able to serve fielding vessels that conduct fichery activities in Indonesian archipelage waters and EEZ.
 Have mooning facilities for folloing vessels of at least 30 G i,
 A dock leight of at least 150 m, with a good depth of at cost minus 3 m.
 Able to accommodate fishing vessels of at least 75 units or
 Able to accommodate fishing vessels of at least 75 units or industries.

There are fish loading and unloading activities and marketing of fishery products averaging 30 tonnes per day, there are fish processing. Able to accommission and agreement and least 2,250 GT
 Diffice and manage the land of at least 10 far. Able to serve fishing vessels that conduct fishery activities in Indonesian coastal waters
Have mooning faulities for fishing vessels of at least 10 Gt,
A dock length of at least 100 m, with a pool depth of at here are fish loading and unloading activities and marketing of fishery products, averaging 5 tonnes per day There are fish processing industry and other supporting east minus 2 m;

Capable of accommodating fishing vessels of at least 30 units or an aggregate amount of at least 300 GT

Utilize and manage a land or at least 5 ha Able to serve tibring vesses that conduct tishey activities in Infomeran coastal valvats.

A dook length of at least 50 m, with a pool depth of at least find the commodating fishing vessels of at least 15 units or an agregation of last in 50.

Capable of accommodating fishing vessels of at least 15 units or an agregation of last in 50.

Untilize and manage the land of at least 1 ha Fishery products at an average of 2 tonnes per day

#### RO KOREA:

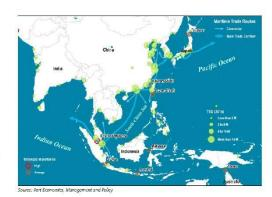
- State-owned fishery harbor:
  - fishery harbor required for development of fishing grounds; also serves as evacuation center of fishing vessels in remote areas
  - Number: 117
- Local fishery harbor:
  - main base serving coastal fisheries
  - Number: 284
- · Village fishery harbor: small-scale; main base for livelihood of people in fishing villages
- Village joint-use fishery harbor: small-scale, and jointly used by fishers and other people in the village

#### **Blue Ports**

- Fish waste collection and reuse
- Solar-powered cold storage facilities
- Monitoring and reporting of IUU fishing
- Collaboration with scientists

## PORTS AND SHIPPING

- 80% 90% of world's trade is through shipping (UNCTAD)
- · EAS countries:
  - 48% of world container port traffic in 2018
  - · Nine of the top ten container ports in the world
  - · Four of the top five ports in liner shipping connectivity
- Port of Singapore:
  - top in the region for quality of port infrastructure
- - · highest in the region for logistics performance index



Liner Shipping Connectivity Index: Top Five Economies (China Q1 2006 = 100) 160 140 120 100 2010 2011 2012 2013 2014 2015 2016 2017 2018 2019 2020 - Singap — Malaysia Source: UNCTAD, 2020





#### **GREEN PORTS FOR BLUE ECONOMY**

#### Issues:

- Air, water, and noise pollution causing environmental degradation and health issues.
- Threats to local marine species.
- Destruction of marine ecosystems/ habitats/ ecology.
- Negative impacts on livelihood of locals.
- · High cost of clean-up
- Bad image for ports and host states/ countries.

Ports	Ranks	Volume (Million TEUs)
Shanghai, China	1	36.54
Singapore	2	30.92
Hong Kong	5	20.07
Busan, South Korea	6	19.45
Jebel Ali (Dubai), UAE	9	15.60
Port Klang, Malaysia	12	11.89
Kaohsiung, Taiwan	13	10.26
Port of Tanjung Pelepas, Malaysia	17	9.10

These ports won the Green Port Award of the APEC Port Services Network (APSN)

World Shipping Council, 2015





#### Malaysia:

- Tackling oil and chemical spills: Emergency Response Plan
  - · Joint cooperation with neighboring countries
- Port Tanjung Pelapas: Port Safety, Health and Environmental Management System (PSHEMS)
- · Ballast Water Management
- · Study of Fuel Quality of Ships in Ports
- Energy, Electricity & Fuel Saving
- **Environment Initiatives**

# COASTAL AND MARINE TOURISM 88% (NE Asia) and 82% (SE Asia) drop in 2020 94% (NE Asia) and 98% (SE Asia) drop in Jan-July 2021 \*\*Comparison of Coastal and Marine Tourism in the Ocean Economy Share of Coastal and Marine Tourism in the Ocean Economy PEMSEA-Jatan NSSC Repps \*\*Source of data: World Bank 2021 \*\*PEMSEA-Jatan NSSC Repps \*\*Source of data: World Bank 2021

#### RECOVERY WITH SUSTAINABLE TOURISM





Responsible Diving Green Fins (UNEP, SE Asia) Dive trails (Singapore)

**ASEAN Green Hotel Award** 





Zero Carbon resorts

Hotels and resorts with **plastic** ban and wastewater treatment and reuse





Ecotourism in marine reserves, parks and MPAs

#### Zero-carbon resorts

#### · Philippines:

- accumulated annual savings of 247 sampled companies: amounted to USD 8,636,208.76;
- > a reduction in energy of 38 MWh;
- > 714,427,966.30 liters of water;
- > avoided 23,348,538.52 kg of carbon emissions

#### Thailand:

- accumulated annual savings of 23 companies is US\$828,612.
- offset the energy consumption equivalent to 15,068 households, and the water consumption of 183 homes
- annual fuel consumption avoided is equivalent to 157 cars, while the avoided carbon emissions offset 1,554 vehicles.

MARINE RENEWABLE ENERGY Ocean energy Japan China ASFAN Wind power • Higher wind speeds are available offshore compared to on land. • Can act as small marine safety zones Offshore · Contribution to biodiversity wind Reef effects and connectivity that can increase farms biodiversity and productivity Structures in the water can create habitat for commercially important fish and invertebrates PEMSEA

#### POLLUTION REDUCTION AND CIRCULAR ECONOMY

#### From waste to resource











Green energy:








- > Regular water quality monitoring
- > Capacity for integrated waste management: wastewater, solid waste, toxic and hazardous waste, plastics, and marine debris
- > Facilities for collection, treatment, proper disposal, recycling, and reuse
- > Affordable financing
- > Access to cost-effective technologies









Solid waste to bricks Biodegradable waste to fertilizer

Waste to energy facility at a landfill



## HABITAT RESTORATION

#### BENEFITS

- Climate change mitigation: blue carbon (carbon sequestration and storage)
  - Mangroves: ~ \$68 B
  - Seagrass: ~ \$40 B
- Protection from erosion, flooding, storm surge
- Other ecosystem services:
  - fisheries, tourism, food ingredients, medicines, nutrient cycling, waste assimilation, etc.
- Job creation:
  - planting, caring, protecting, monitoring, research





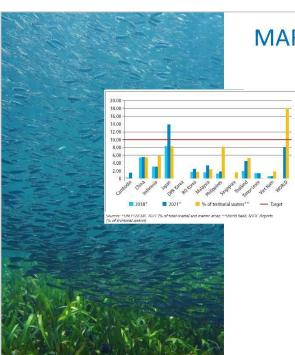






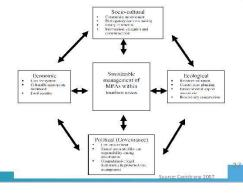






#### MARINE PROTECTED AREAS

- 1. More sites need to be protected
  - · Key biodiversity areas
  - Protection of mangroves, seagrass, and coral reefs as integrated system
  - % of territorial and EEZ areas
- 2. More effective management of MPAs, LMMAs, OECMs
- 3. Advantages of MPA networks and complexes
- 4. Synergies
- 5. BBNJ



## **Knowledge Management and Capacity Development**

#### Monitoring, Forecasting and Modeling, Restoration and Protection

- Data analytics and modeling
- Digitalization
- Use of innovative technologies:
  - Artificial intelligence and deep learning
  - > Sensors
  - Drone, satellite, and aerial imagery
  - > Internet of Things (IoT)
- · Carrying capacity studies
- Fish stock assessment
- Climate change vulnerability and exposure assessment, forecasting, impact modeling

# Environment and natural resource accounting

- Ocean accounts
  - GVA of ocean economic activities and employment
  - Natural capital and ecosystem services (mangroves, coral reefs, seagrass, salt marsh)
  - Backward and forward linkages, multiplier effects
- · Fisheries accounts
- Forestry accounts
- Water accounts
- Waste accounts
- Environmental damage
- · Climate change

# Sustainable fisheries and habitats

- Fishing vessels: Universal monitoring, control and surveillance
- · Habitat and biodiversity protection
- Use of innovative technologies:
- Electronic catch documentation and traceability system
- digitalization, blockchain, information management
- imagery, machine learning models, and computer vision technology
- visible infrared imaging radiometer suite (VIIRS)
- Role of women and traditional knowledge





www.pemsea.org

## Traditional Knowledge: Ecological and Cultural Information

Vital information from elders and traditional marine harvesters supports marine planning decisions

Many scientific studies of local ecosystems would not have been possible without the knowledge-base of indigenous people helping researchers.

Important places for fishing and gathering diverse

'Seasonal rounds' for when and where different species are

Traditional fishing, gathering and food preparation

Important cultural and archaeological

Travel and trade routes of indigenous

Observed changes or trends in species abundance and distribution over time





www.pemsea.org

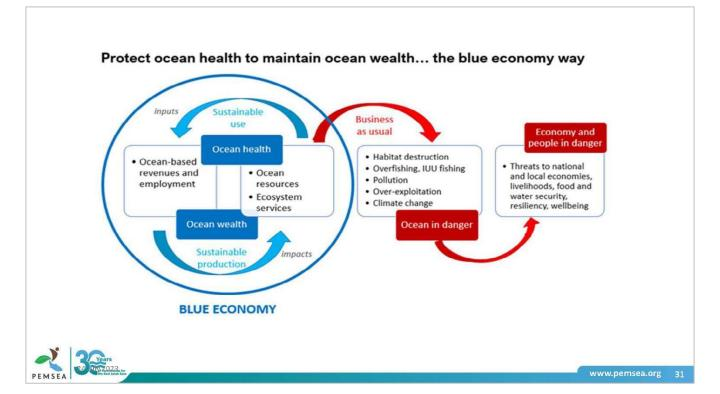
30



# **Gender Equality and Social Inclusion**

- · Role of women
  - > In society, coastal communities
  - Opportunities in blue economy sectors
  - Role in habitat restoration, protection, and monitoring
- · Diversity in labor force
- Marginalized sectors
  - > fisherfolk
  - > Indigenous peoples (IPs)
  - > seniors and children
  - > PWD

www.pemsea.org



# **Impacts**

- Increased awareness and understanding
- Foster interagency and multisectoral collaboration
- Applications in policy and planning
- International recognition

# **Challenges**

- Lack of common understanding of blue economy
- Data availability/access to data
- Lack of capacity (blue economy- new concept)
- Lengthy processes (start/ review period)





# Transitioning to blue economy

Build a shared understanding of the ocean and blue economy.

- Blue economy assessment (National State of Ocean and Coasts Report)
- · Ocean accounting
- Ocean monitoring and modeling
- Digitalization of ocean economy and application of innovative and smart technologies

Orient blue economy financing towards ecosystem recovery, building resilience, and pollution management.

- Blue economy plan, financing and investment
- Nature-based job programs, including habitat restoration and protection
- Incentives for sustainability and resiliency upgrades (waste mgt and recycling, decarbonization, modernization of fisheries and postharvest facilities, green ports and ships, marine renewable energy, marine biotechnology, etc.)

Improve ocean governance to unlock economic development, spur investments, and improve climate resilience.

- Taking an archipelagic view of overall development planning
- Institutionalizing integrated coastal and ocean management
- Establishing a high-level coordinating mechanism and permanent body at the national level





www.pemsea.org

#### -

# Regional organizations dealing with transboundary/LMEs coastal and ocean issues



























www.pemsea.org

# Thank you!



www.pemsea.org http://seaknowledgebank.net/



facebook.com/pemsea



twitter.com/pemsea



linkedin.com/company/pemsea



instagram.com/pemsea.rf

EAS Congress 2024
Xiamen City, PR China
6-\* November 2024

# **Plenary Session I**

: Ocean and Coastal Challenges and Priorities in Asia and Pacific Region



### **Rory Scarrott**

#### **University College Cork**

Rory Scarrott is a senior postdoctoral researcher in University College Cork's Environmental Research Institue. His research focuses on connecting marine and coastal stakeholders with opportunities in the space sector, satellite-derived data and Europe's growing network of data infrastructures and standards.

Rory is an ecologist at heart, with a doctorate that looked at the structure of ocean-surface heterogeneity over space and time for the North Atlantic. From his own experiences, he is keenly aware of the importance of life-long education and capacity building. Through projects such as the Horizon 2020 DOORS, the European Space Agency-funded Blue Economy project, and the E.U. INTERREG-funded KETMaritime project, he engages with a wide range of institutional, business, and social stakeholders, connecting them to problem-solvers and solutions in Europe's technology sectors such as Space and IT. He recognizes the challenges experts and communities face in embracing new technologies and approaches, delivering change-focused policy roadmaps to connect people with technology solutions they can shape and use, and equip them with the skills, training and connections to fully harness them.



#### MR. MAHESH PRADHAN

#### **Coordinator, UNEP COBSEA**

With nearly three decades of experience with the UN Environment Programme, Mr. Mahesh PRADHAN was appointed as COBSEA Coordinator on 1 June 2022 and is currently based in Bangkok, Thailand. COBSEA is an intergovernmental mechanism that brings together nine countries (Cambodia, People's Republic of China, Indonesia, Republic of Korea, Malaysia, the Philippines, Thailand, Singapore and Viet Nam) for the sustainable development and protection of the marine environment and coastal areas of the region. Over 2021-22, Mr Pradhan served as interim COBSEA Coordinator, while concurrently leading UNEP's global efforts on sustainable nutrient management from UNEP HQs in Nairobi, Kenya. COBSEA's current efforts are focused on Marine Litter and Plastics, through implementation of a Regional Action Plan on Marine Litter. In addition, efforts are underway for the implementation of a new Framework on Marine and Coastal Ecosystems, closely aligned to the Kunming-Montreal Global Biodiversity Framework.

Email: mahesh.pradhan@un.org



#### **ANDISWA MLISA**

## **Principal Advisor Business Development, Pacific Community (SPC)**

Andiswa Mlisa is Principal Advisor for Business Development at the Pacific Community (SPC) Partnerships, Integration, & Resource Mobilisation Office (PIRMO), and serves as the Lead on Digital Earth Pacific. Andiswa has extensive executive leadership experience associated with the use and promotion of Earth observation, digital data infrastructures, capacity and industry development, strategic partnerships, and business development. Previously, Andiswa was the Acting CEO of the South African National Space Agency (SANSA) after serving as SANSA's Managing Director of the Earth Observation Program and has participated in GEO activities and governance for many years, including establishment and coordination of AfriGEO and Co-Chair of GEO Programme Board.

Email: andiswam@spc.int

6th Symposium | Seoul, South Korea | OCT 31 ~ NOV 2, 2023



# Ocean and Coastal Challenges and Priorities in Asia and Pacific Region

Rory Scarrott<sup>1</sup>

<sup>1</sup>MaREI Centre, ERI, University College Cork, Ireland; Thank you to **Aimee Gonzalez** and **Joydeep Chakrabartty** 

# Who am I?

6th Symposium | Seoul, South Korea | OCT 31 ~ NOV 2, 2023

- Senior post-doctoral researcher based in University College Cork, Ireland.
- 2. Look at how to connect satellite data to marine stakeholders in the Atlantic and Black Sea regions.
- An ecologist by background
- 4. Special interest in training and capacity building to support technology uptake









r.scarrott@ucc.ie

# Who am I?

6th Symposium | Seoul, South Korea | OCT 31 ~ NOV 2, 2023

#### Currently I work on:

 European Space Agency funded Blue Economy project, looking at how marine technology innovation clusters can help connect Atlantic stakeholders to satellite data.



running training and capacity building in the Black Sea region, to connect marine stakeholders to European data opportunities





www.doorsblacksea.eu

# This session

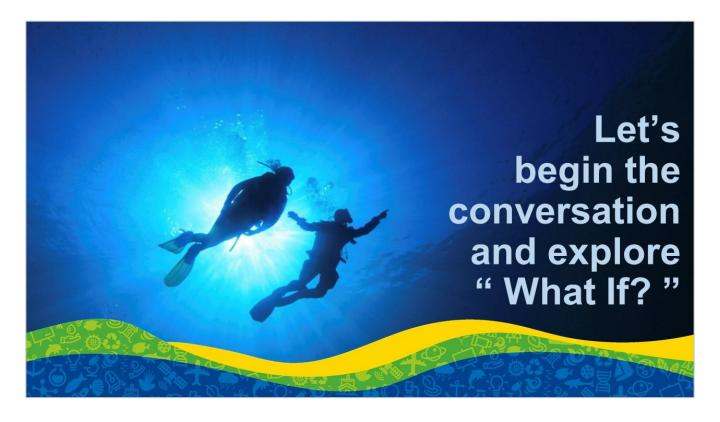
6th Symposium | Seoul, South Korea | OCT 31 ~ NOV 2, 2023

# Ocean and Coastal Challenges and Priorities in Asia and Pacific Region.

- Highlight examples where regional efforts to address their ocean and coastal challenges, have been restrained by regional capacities
- Explore where satellite data could help, and what limits people's ability to use it
- An opening discussion



11:30 - 11:35	Welcome from chair	Rory Scarrott (University College Cork)
11:35 - 11:45	Towards Roadmap 2030: Marine Challenges and Priorities for the Asia Pacific region	Mahesh Pradhan (Coordinator, COBSEA)
11:45 - 11:50	GEO Blue Planet Opportunities	Emily Smail (GEO Blue Planet, NOAA, University of Maryland)
11:50 - 11:55	Facing reality – a sense check	You (the audience)
11:30-12:15	Focusing on People: The importance of considering regional socio-economic contexts for technology uptake	Andiswa Mlisa (The Pacific Community)
12:15 – 12:30	Panel and audience <b>deep dive</b>	Mahesh Pradhan (COBSEA) Andiswa Mlisa (The Pacific Community) Suk Jae Kwon (KIOST) Laura David (UP Marine Science Institute) Yegor Volovik (Secretary Director, NOWPAP) You (the audience)





BLUE PLANET

Mahesh Pradhan
UNEP COBSEA Coordinator
Bangkok, Thailand

for the Asia Pacific Region

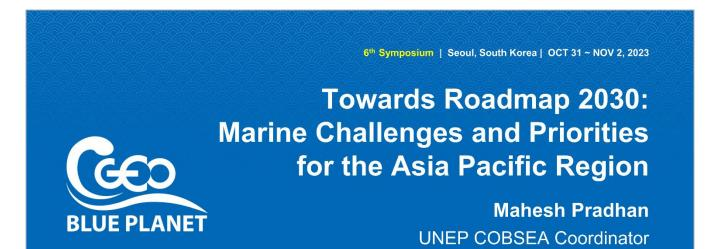
# **Outline**

- 1. Asia Pacific region
- 2. Triple Planetary Crises
- 3. Pollution Marine Litter, Nutrients
- 4. Marine and Coastal Ecosystems
- 5. Climate Change
- 6. Regional Seas and Ocean Governance
- 7. Conclusion

6th Symposium | Seoul, South Korea | OCT 31 ~ NOV 2, 2023



Image Credit: NOAA



## **Outline**

- 1. Asia Pacific region
- 2. Triple Planetary Crises
- 3. Pollution Marine Litter, Nutrients
- 4. Marine and Coastal Ecosystems
- 5. Climate Change
- 6. Regional Seas and Ocean Governance
- 7. Conclusion

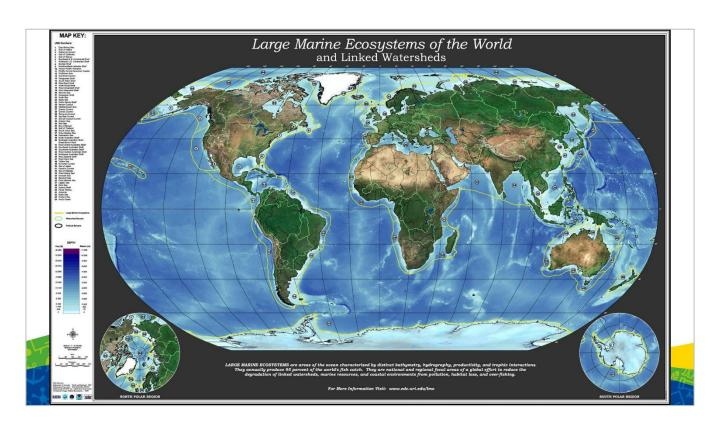
6th Symposium | Seoul, South Korea | OCT 31 ~ NOV 2, 2023

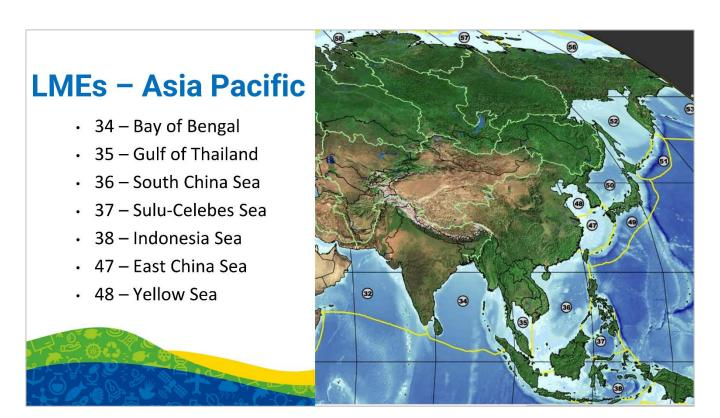
Bangkok, Thailand




Image Credit: NOAA









## **Marine Pollution**



Kunming-Montreal Global Biodiversity Framework

Marine Litter and Plastic Pollution & Nutrients Pollution



By 2025, prevent and significantly reduce marine pollution of all kinds, in particular from land-based activities, including marine debris and nutrient pollution

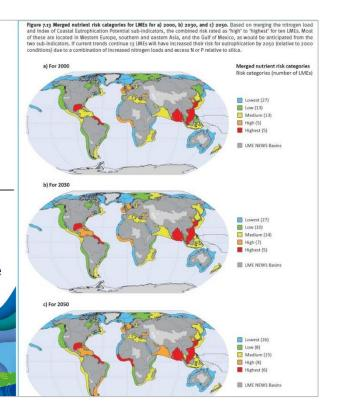
## TARGET

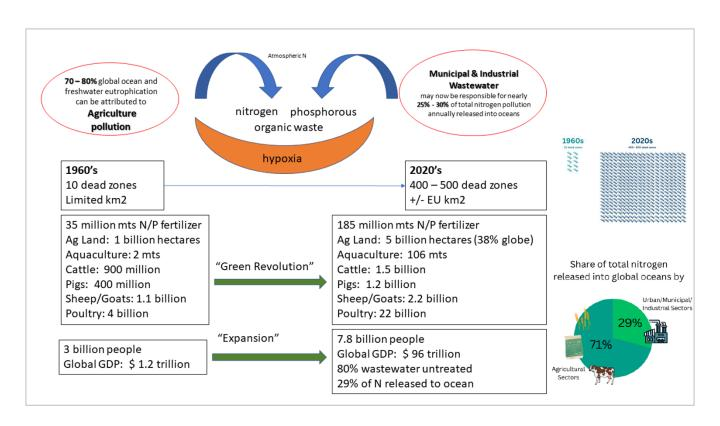
Reduce pollution risks and the negative impact of pollution from all sources, by2030, to levels that are not harmful to biodiversity and ecosystem functions and services, considering cumulative effects, including: reducing excess nutrients lost to the environment by at least half including through more efficient nutrient cycling and use; reducing the overall risk from pesticides and highly hazardous chemicals by at least half including through integrated pest management, based on science, taking into account food security and livelihoods; and also preventing, reducing, and working towards eliminating plastic pollution.

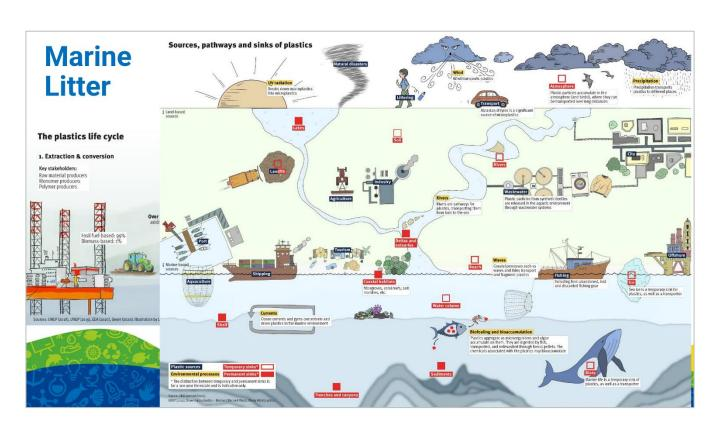
Coastal pollution is one of the most serious threats to the world's coastal ecosystems

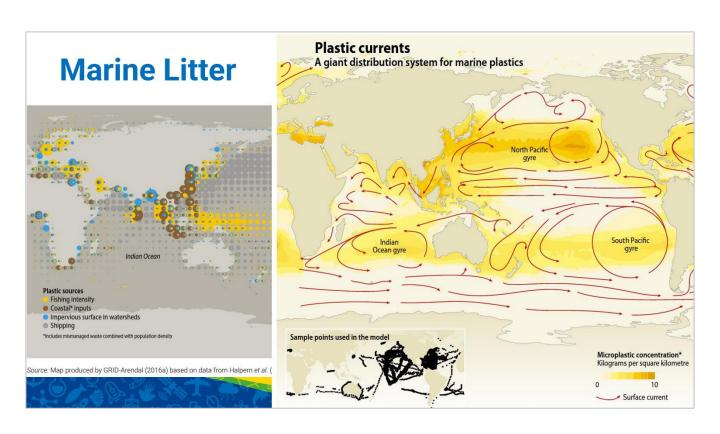
70-80% of global wastewater is discharged untreated into the ocean

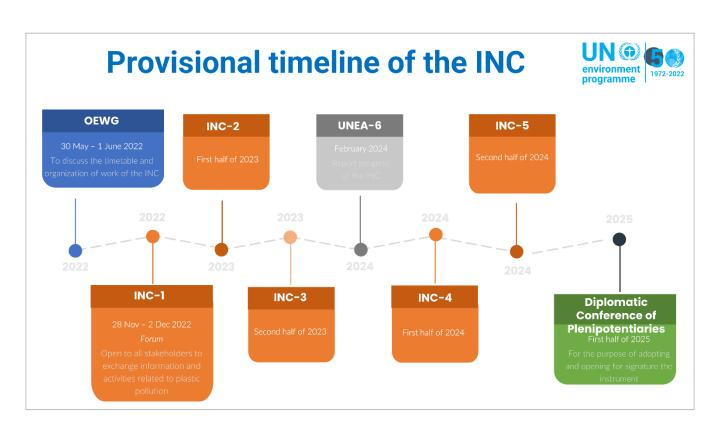
One of the main threats to coastal waters is the increasing levels of nutrients reaching the ocean from cities and agricultural activities Globally over 500 dead zones have been identified covering an area roughly the size of the EU



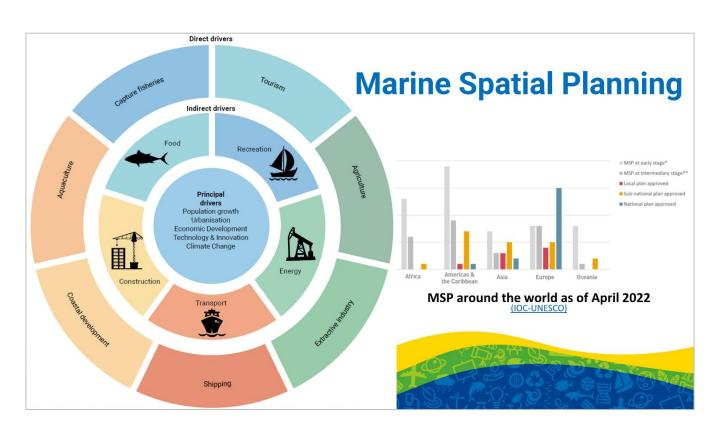











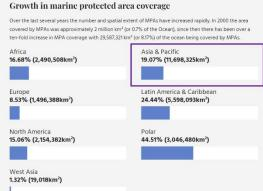


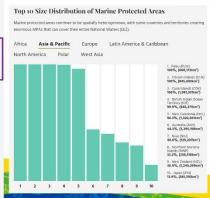
## **Marine Protected Areas**

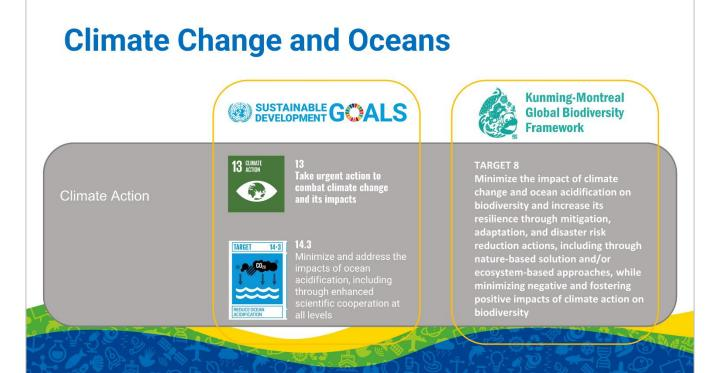
## MPAs in the world

(Protected Planet)



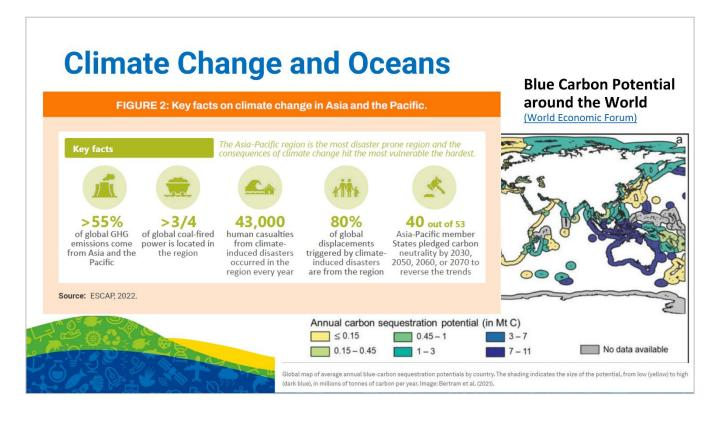






## Climate Change and Oceans Wave decreased with healthy coastal habitats Wave height Coral reefs Wave height Coral reefs Wave height Coral reefs Mangroves Mangroves Mangroves Adapted from Whischel et al. (2016)

Source: Hein et al. (2020)





## 2030 - halfway there already! Progress assessment for the 17 Goals based on assessed targets, 2023 or latest data (percentage) Life below water G3 G5 The Sustainable Development Goals Report Special edition G8 The ocean is in a state of emergency as increasing eutrophication, acidification, ocean warming and plastic pollution worsen its health. G11 Additionally, the alarming trend of overfishing persists, leading to the depletion of over one third of global fish stocks. G13 While there has been some progress in expanding marine protected areas, combating illegal, unreported and unregulated fishing, banning

10

40

Stagnation or regression Insufficient data

On track or target met

60 70 80 90

Fair progress, but acceleration needed

fishing subsidies and supporting small-scale fishers, action is not

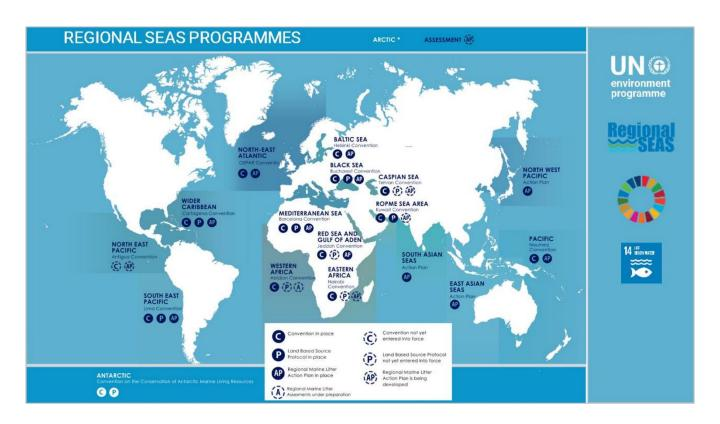
To counter these trends, swift and coordinated global action is


imperative. This entails increasing funding for ocean science, intensifyi conservation efforts, advancing nature- and ecosystem-based solutions, addressing the interconnections and impacts of human-induced pressures, and urgently turning the tide on climate change to safeguard


advancing at the speed or scale required to meet Goal 14.

the planet's largest ecosystem.


**2023** 







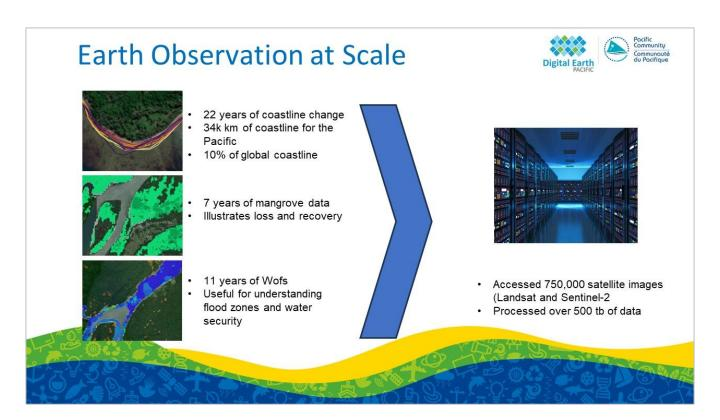


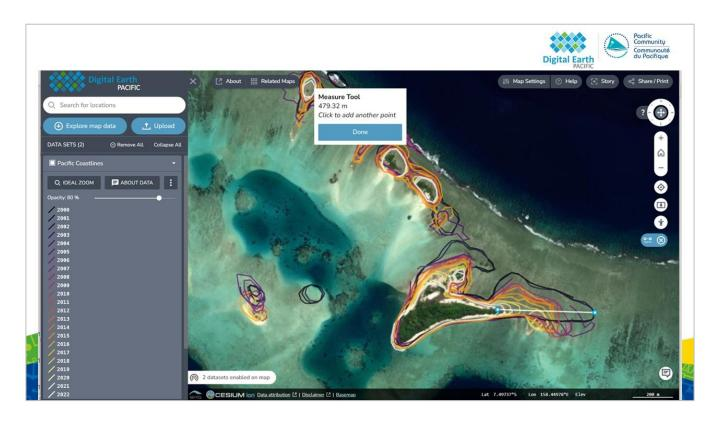




# Digital Earth — Expanding Globally Digital Earth Digital Earth





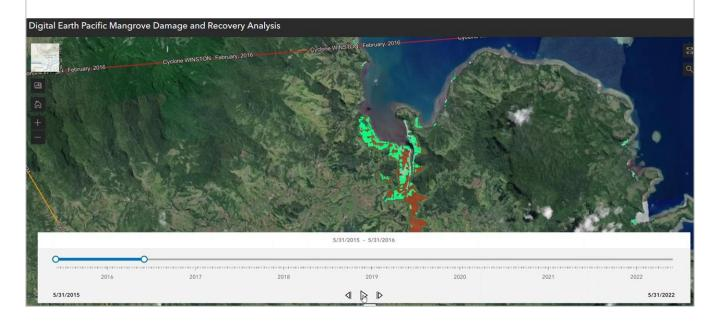


## Partnership with Esri










## Call to Action

- We want to engage with member countries to:
  - Demonstrate current capabilities and products and understand relevance to your country
  - Improve existing products through co-design
  - · Identify additional use cases and quick wins
  - Identify opportunities for workshops focused on capacity development
- Improve satellite data coverage
- Develop partnerships that support the long-term sustainability of Digital Earth Pacific
- Embed DEP in your science-policy interface to drive action and decision making from DEP products and services



## For More Information





www.digitalearthpacific.org

Contact us at dep@spc.int

@DEarthPacific





## **Plenary Session II**

: Digital Solutions for Sustainable Oceans



Dr. Ryo Furue
JAMSTEC

Ryo Furue received his PhD in physical oceanography from the University of Tokyo in 1999. He has a wide interest in ocean dynamics. His past and current studies include the global thermohaline circulation, numerical modelling of microscale turbulence, dynamics of equatorial currents, and dynamics of currents around Australia. He worked as a researcher at the University of Tokyo and then at the University of Hawaii before his current workplace, JAMSTEC, Japan.

Email: furue@jamstec.go.jp



## **David Kim**

## **CEO, Samwoo Immersion**

David Kim is a former merchant mariner who received his Ph.D. in Marine Police and M.S. in Marine Transportation Information Engineering from Korea Maritime University. He then founded Samwoo Immersion, a marine IT company, which he has been running since then.

Samwoo Immersion is a company that develops and provides on-site problem-solving solutions using VR/XR/Digital Twin technologies. The company focuses on projects that implement location-based information based on GIS technology as a 3D virtual world, i.e., Digital Twin. Samwoo Immersion also actively utilizes VR/XR-based content and solutions for the training of marine and ship-related personnel. In addition, the company established SWXR CAMPUS, the world's first talent development training center, and is continuously building a talent development platform through the XR Eco-Friendly Ship Training Center course.

Email: kdavid73@samwooim.com

English website: https://samwooim-eng.imweb.me/?redirect=no



## DR. CHOLYOUNG LEE

## Director at the Marine Bigdata & A.I. Center / KIOST

Cholyoung Lee holds the position of Director at the Marine Bigdata & A.I. Center at the Korea Institute of Ocean Science and Technology (KIOST). In this role, he conducts research and project planning related to the collection, processing, analysis, and visual representation of spatial bigdata in various fields, including oceanography, fisheries, and shipping. Lately, he has taken on the role of project leader for the 'Building Coast Bigdata Platform and Centers' project, which is supported by the South Korean Ministry of Science and ICT. In this capacity, he manages the data collection, standardization, and operation of a platform for marine-related bigdata produced by 24 institutions and companies, with the aim of making it accessible within the industry. This significant work contributes to the discovery and spread of data-driven innovations in the marine and fisheries sector. He also directly participated in spatial bigdata analysis for zoning during the first phase of the MSP project (2018-2021) and made valuable contributions to standardizing and drafting guidelines for assessing marine spatial characteristics. Besides, he has a keen interest in monitoring and cleaning up marine litter. He's a contributing member of the Our Sea of East Asia Network (OSEAN) and actively participates in related activities, including proposing methods for the selection of nationwide marine litter monitoring sites using GIS technology. Cholyoung Lee pursued his undergraduate studies in the Engineering of Minerals and Resources, specifically Applied Geophysics, at Inha University in Incheon, South Korea. He continued his academic journey by majoring in Geographic Information Systems (GIS) for both his master's and doctoral studies at the same university.

Email: cylee82@kiost.ac.kr



## **Dr. Leontine Baje**

## Fisheries Advisor - Oceanic Fisheries Program, Pacific Community

Dr Leontine Baje has served in the national fisheries administrations of her home country Papua New Guinea for 11 years and the Federated States of Micronesia for 2.5 years prior to joining the Pacific community as a fisheries advisor in 2022. Her current role is focused on supporting Pacific Island countries and territories to discuss, plan and implement the transition of paper-based reporting to electronic reporting and monitoring. Her post graduate studies focused on the biology, ecology and ecological risk assessment of coastal sharks in Papua New Guinea.

Email: leontineb@spc.int

## Enhancing User Experience in the Western Pacific and Marginal Seas of South and East Asia Through Digital Ocean Twins





Ryo Furue, Yasumasa Miyazawa and Swadhin Behera Application Laboratory, JAMSTEC



Developing a digital representation of the earth system

Ocean and climate predictions and applications - unleashing the power of

## West Pacific and Marginal Seas of South and East Asia (WPMSEA) is an important region in the world



- Fishery: These seas are home to a diverse range of marine life, including important fish stocks that support the livelihoods of millions of people in the region. The fishing industry is a crucial source of food and income.
- > Trade and Transportation: These seas serve as major trade routes, connecting the countries of East and Southeast Asia with each other and with the rest of the world.
- > Energy Resources: The WPMSEA are also rich in oil and gas reserves
- ➤ Climate variation and change: The WPMSEA are highly vulnerable to the impacts of climate variation and change, including typhoon, extreme events, rising sea levels
- ➤ Ocean health: Pollution from various sources, including marine plastics, besides marine heat waves is a major threat to the health of the region's marine ecosystems.
- Economic development and sustainability: Economic development is fast. Research on sustainable development strategies that balance economic growth with environmental protection and social equity is essential for ensuring long-term prosperity and stability of the region.
- Policy: Effective policy is critical for the conservation and sustainable use of the WPMSEA's marine resources. Science based policy frameworks, governance structures, and regulatory mechanisms will help policy decisions.





- > The regional hub will develop capacity in both cutting-edge science and advanced prediction systems by understanding gaps and co-developing solutions
- > Support sustainable developments and ocean literacy
- > Improve user experiences through smart and interactive interfaces











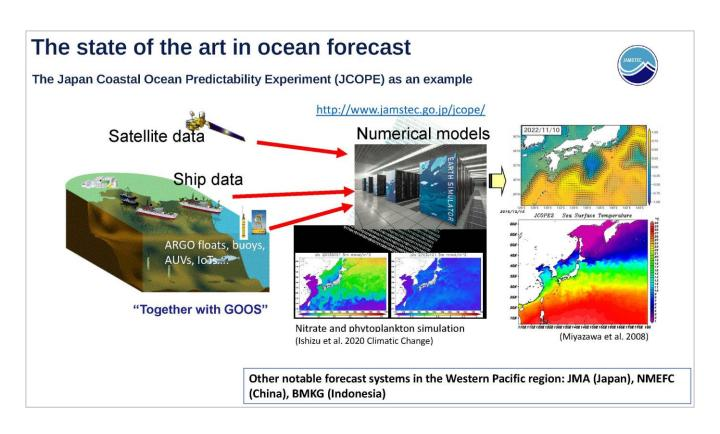


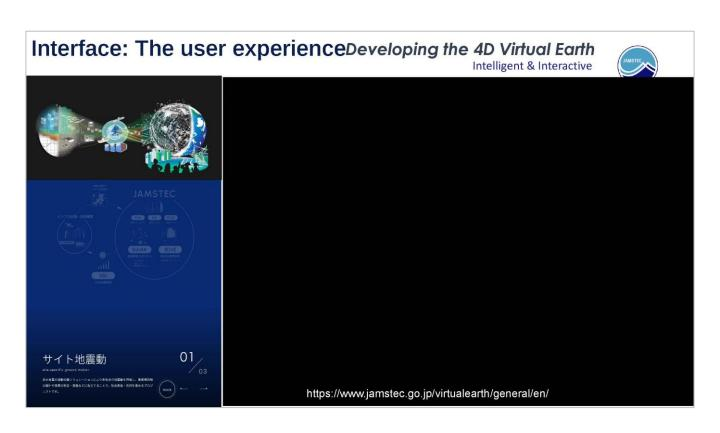


## Recognizing the gaps for developing the regional system

- o Identify gaps in our understanding and develop necessary steps and research directions
- o Identify gaps in observations to improve analyses and simulations/predictions
- o Identify gaps in our operational products for better user experiences
- o Identify gaps in capacity to develop it in the region
- Identify issues in policies and their implementations for sustainability and economic improvements

0 ....







## Strengthening science for better products and services

Support sustainable developments and ocean literacy:

- > Ocean forecast systems have evolved and now provide useful information to various user communities.
  - \* However, still a lot needs to be done to improve our understanding and predictions.
- ➤ The WPMSEA regional team will work together with many centers in the region to develop the region's capacity in both cutting-edge science and advanced prediction systems by understanding gaps and codeveloping solutions.
- ➤ Improve user experiences through smart and interactive interfaces.
  - Digital twins are envisioned to revolutionize ocean prediction studies and enrich user experiences with sophisticated interfaces. (The scientific community will also be benefited.)

This can be achieved through collaborations even with other research disciplines, for value-added information generation





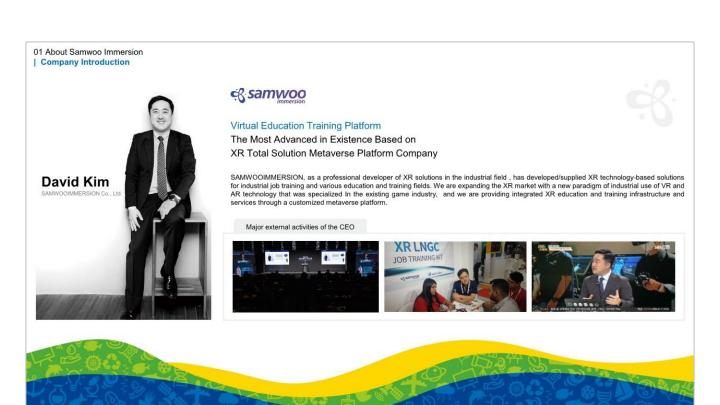
## **Outline**

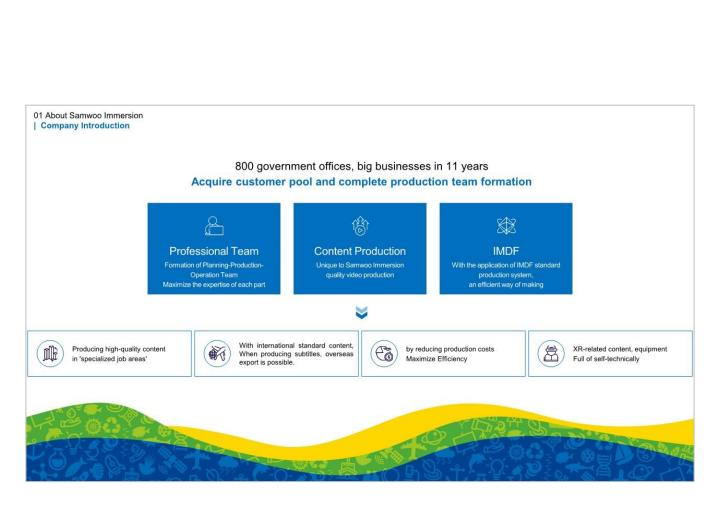
- 1. Company Introduction
- 2. XR Solutions
- 3. Training Center
- 4. Metaverse Platform
- 5. Digital Twin Solutions

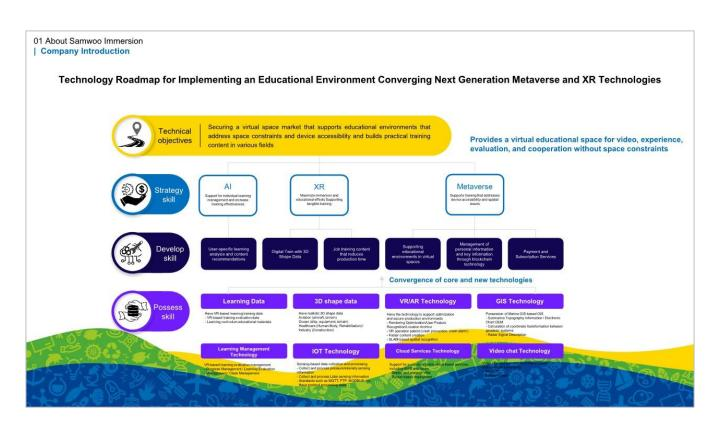
6th Symposium | Seoul, South Korea | OCT 31 ~ NOV 2, 2023




Image Credit: IMXR® Defense














## 02 IMXR XR Solutions



Due to stricter safety and environmental regulations, the demand for eco-friendly ships is Increasing, but high cost of training for sailors and requiring long-term training.

> When training with XR Low cost, short training



To strengthen the competitiveness of aviation MRO, the government also Market expansion, integration with IT technology, and large-scale support are planned.

Through XR

Professional technical

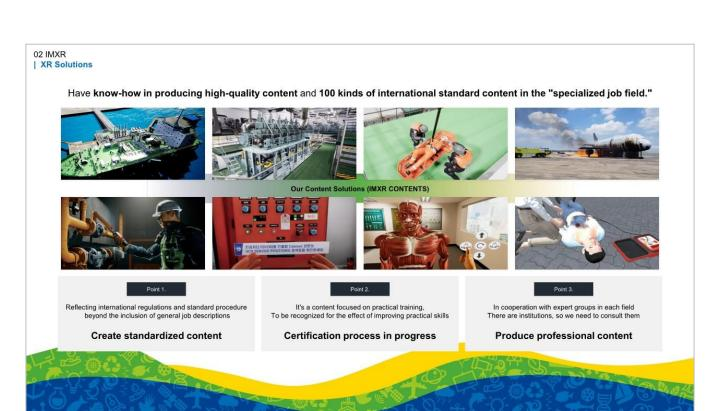
Capabilities enhancement



Medical education institutions require essential practice, Lack of infrastructure often makes it difficult to practice properly.

Training with XR

Address infrastructure shortages
and enable repeat learning



## 02 IMXR XR Solutions

## XR Integrated Contents for Training IMXR CONTENTS | Ship

It is a practical education and training content produced based on the educational know-how of experts in various fields such as marine, industrial, aviation, and medical care, which is beyond the limits of general cramming education.

Beyond simple educational software, you can experience the industry in virtualized environments and learn the same level of training over and over.

## Sailor Emergency response

IMXR Ship Job Training VR Content



## Strengthening the Safety of Coastal Passenger Ship

IMXR Ship Job Training VR Content



## Marine Safety Accident - Rope Hit Accident

IMXR Ship Job Training VR Content



## LNGC Cargo management

IMXR Ship Job Training VR Content



## 02 IMXR | XR Solutions

## XR Integrated Contents for Training IMXR CONTENTS | Safety

It is a practical education and training content produced based on the educational know-how of experts in various fields such as marine, industrial, aviation, and medical care, which is beyond the limits of general cramming education.

Beyond simple educational software, you can experience the industry in virtualized environments and learn the same level of training over and over.

## Port worker industrial accident

IMXR Industrial Safety VR Content




## How to deal with this current

IMXR Living Safety VR Content



## Natural disasters (Typhoons, earthquakes, water activities)

IMXR Disaster Safety VR Content

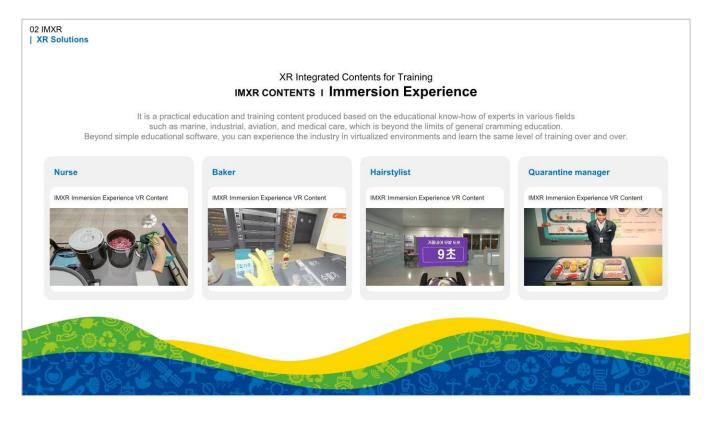


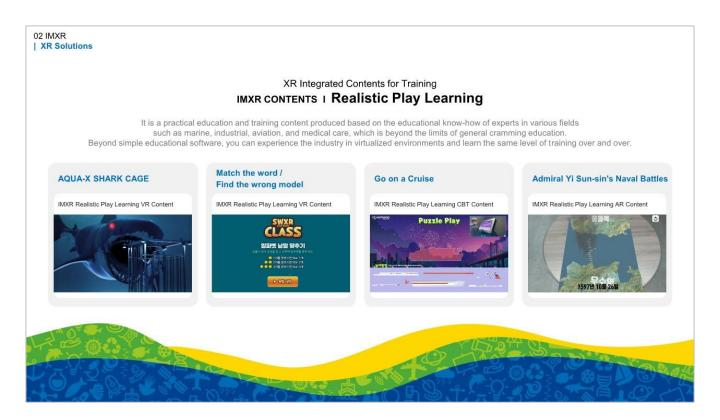
## Ladder crash


IMXR Industrial Safety VR Content




## 02 IMXR | XR Solutions XR Integrated Contents for Training IMXR CONTENTS | National Defense It is a practical education and training content produced based on the educational know-how of experts in various fields such as marine, industrial, aviation, and medical care, which is beyond the limits of general cramming education. Beyond simple educational software, you can experience the industry in virtualized environments and learn the same level of training over and over. Submarine Engine Maintenance Flight Practice Imaging System Air Force Aircraft Training **Landing Force Training** Training IMXR National Defense XR Content IMXR National Defense XR Content IMXR National Defense XR Content IMXR National Defense XR Content




















### 03 SWXR CAMPUS | Training Center

### World's First XR-based Job Training & Human Resources Development Center

### SWXR CAMPUS | XR ECO-SHIP Job Training Center

The XR ECO-SHIP Job Training Center will provide actual eco-friendly ships (eco-friendly fuel carriers/eco-friendly fuel ships/eco-friendly fuel bunkering ships/eco-friendly fuel bunkering trucks) You can experience and learn all processes related to the operation of eco-friendly ships by using expanded reality-based educational contents.



Realistic representation of various ship structures and devices such as deck, manifold, CCR, CMR, loading arm, and safety equipment.



Control of various cargo transport devices such as pumps, valves, compressors, N2 generators, etc. using IAS



On-site practical training through analysis of key concepts and laws for each task through curriculum development by LNGC practical training experts

Improve professional practice, international legal education through XR training

Realistic modeling when training with XR

Control cargo transport equipment with XR

### 03 SWXR CAMPUS

### | Training Center

### World's First XR-based Job Training & Human Resources Development Center SWXR CAMPUS I SWXR CLASS

It is an XR-based next-generation education system and experience center that enables safety and job experience and play learning for children and teenagers. You can experience a wide range of fields that are difficult to access in one space, and you can expect a natural learning effect through experience.

### Natural learning effects through experience

















Ability to experience a wide range of areas












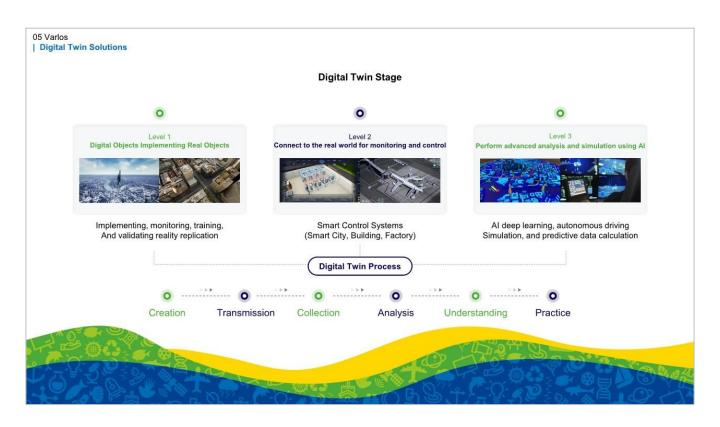
### 'Future-style Group Training' Metaverse Group Training Group training that is not limited by time and place I Metaverse Group Training



By applying the metaverse, a major technology of the Fourth Industrial Revolution, to emergency response training, we can expect a great effect on preventing crisis response in various situations that require mutual cooperation in job training.

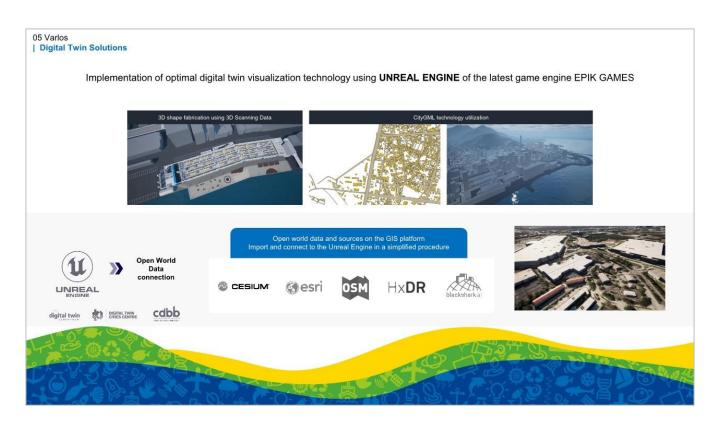















05 Varlos

| Digital Twin Solutions

### **VARLOS®**

### **Building Control Monitoring Digital Twin System**

It is a **DT-based integrated control and monitoring system for pest control in the Jagalchi market**. It provides integrated data management for existing legacy equipment, visualization of specialized information through various sensors, detection of emergency situations, equipment blocking, and evacuation support functions.





### Busan Facilities Management Corporation Jagalchi Market

- Preemptive facility management service using digital twin technology, disaster and disaster prevention support
- Implement basic machine learning and forecasting models and use large media walls to visualize seawater information
- A service based on fire detection and machine learning to escape dangerous areas and guide them to a safe path


### **VARLOS®**

### Smart Construction Technology Marine Construction Safety Monitoring Digital Twin System

A solution for **preventing safety accidents (collision accidents)** between ships by integrating and managing transit ships and working ships in the target area using location information



A safe information system has been established by adding augmented reality (AR) technology to the marine construction safety monitoring system to check ship information in real time and establish a route for safety work during work.



It is an Al-based ship collision prevention system (Al-MASTER) that can recognize and judge collisions between fishing boats and coastal small ships based on Al with ship collision detection and avoidance algorithms.



Using deep learning and camera calibration, the recognition of ships passing through CCTV images and It is designed to classify and represent AIS-based adenoma.



05 Varlos | Digital Twin Solutions

### **VARLOS®**

### Smart Construction Technology Marine Construction Safety Monitoring Digital Twin System

A solution for **preventing safety accidents (collision accidents)** between ships by integrating and managing transit ships and working ships in the target area using location information



AR technology that overlaps construction section information and chart information is added using CCTV filming the target sea area, so ship information can be checked in real time and a route for safe work can be set during work.



The only way to prevent accidents at sea was to check the radar on the ship or visually, so night work was difficult for small ships and the exposure of accidents was high, so Samwoo Emotion's technology was adopted.



Using CCTV filming the target sea area, AR technology overlapping construction section information and chart information is added, so ship information can be checked in real time, and the route for safety work can be set during work, so the construction was completed without accidents.


User I 금호건설

User I KUKDONG



# VARLOS® Ship Monitoring Digital Twin System It is a digital twin system that integrates and manages data collected from ships and visualizes ship operation data and ship construction and simulation information, which is used to increase ship operation efficiency and safety and ship construction productivity \*\*WARLOS\*\* VARLOS\*\* VARLOS\*\* VARLOS\*\* Variable Management Disclar, Tree System\* \*\*Provides web-based VR content adding capabilities\* \*\*Provides web-based VR content adding capabilities\* \*\*Service providers such as institutions and instructors can use editors to edit VR content.







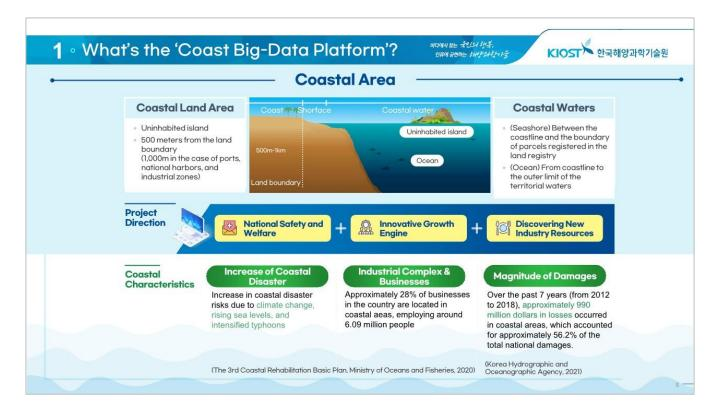
### **Outline**

- 1. What's the 'Coast Big-Data Platform'?
- 2. Strategies to Promote the Use of Bigdata
- 3. Innovation Services in the CBP
- 4. Future Plans for Self-Sustainability

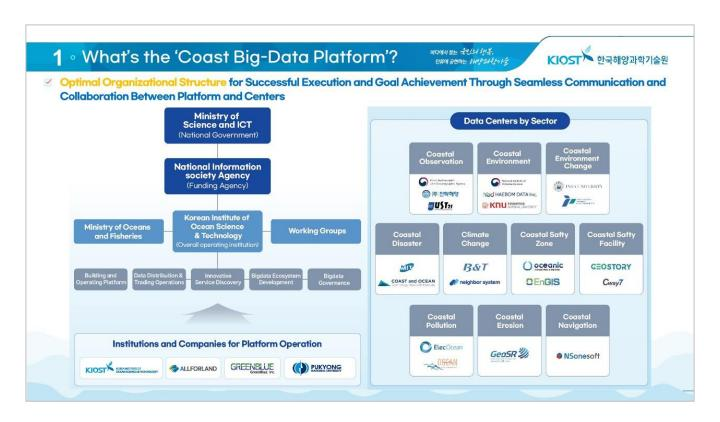
6th Symposium | Seoul, South Korea | OCT 31 ~ NOV 2, 2023

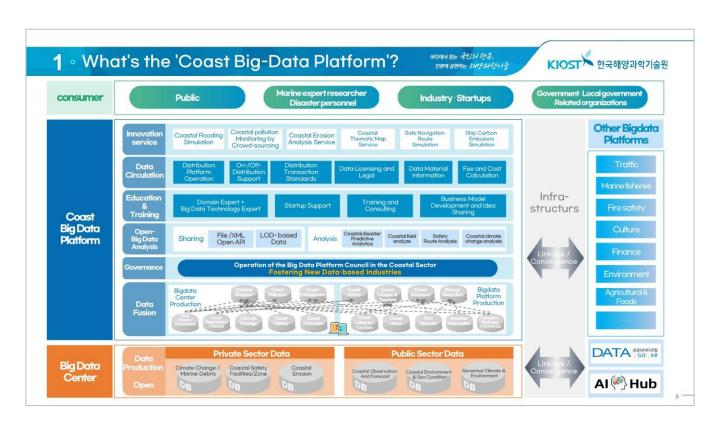


Image Credit: Cholyoung Lee @KIOST Title: God Bless 'Research Vessel Isabu' (\*) Awarded in the 2022 Photograph Contest @KIOST









### 1 • What's the 'Coast Big-Data Platform'? Coast Big-Data Platform Webpage GONT STREET GONT ST



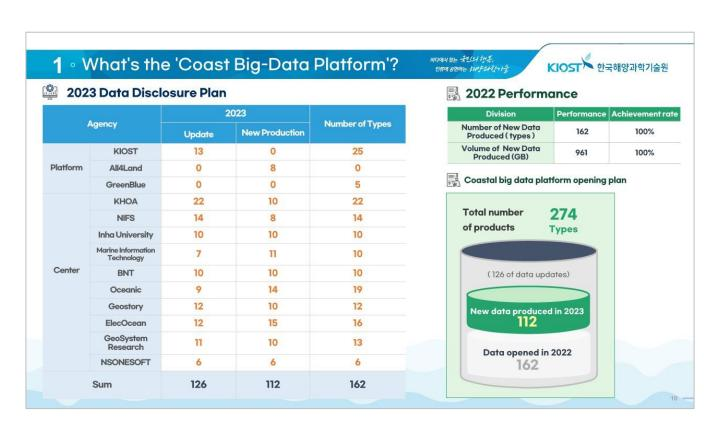
### 비디에서 찾는 코인의 한복, 인류에 공한하는 참가하다 수

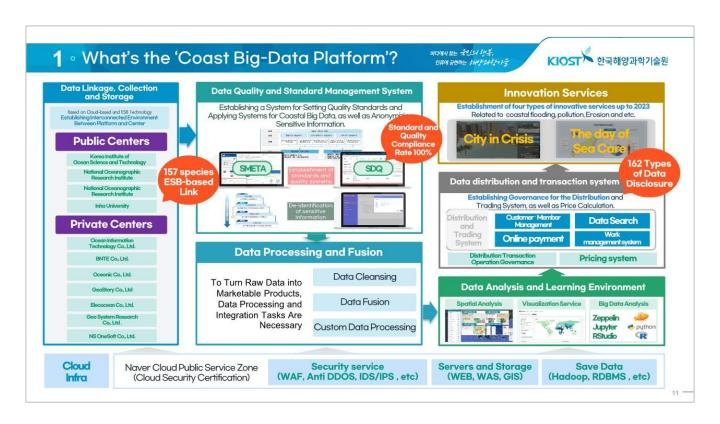
### KIOST 한국해양과학기술원

### Data Disclosure Performance by Category (Up to July 2023)

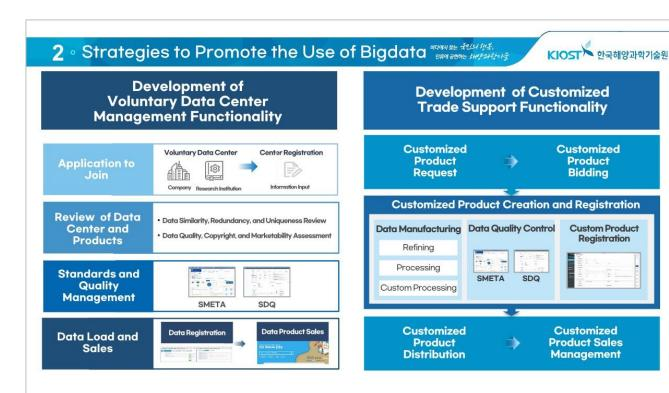
Categories	Number of Types	Data
Coastal Climate Change	36	269,172
Coastal Safety	33	2,412
Coastal Disaster	19	3,247
Coastal Pollution	9	58
Coastal Environment	46	14,582
Coastal Erosion	18	453
Coastal Operation	6	41
Entire	167	289,965

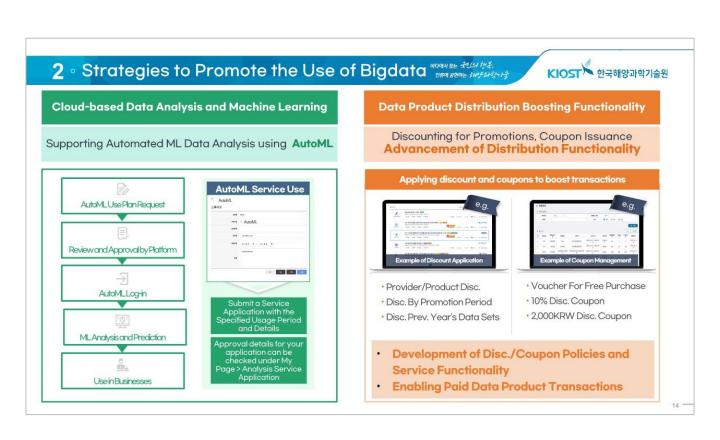
https://www.bigdata-coast.kr











### 



Activities to Foster the Coastal Big Data Ecosystem through Data Utilization Support and Expert Workforce Development

### Consulting and Technical Support

- Internal and External Big Data Expert Pool Development and Technical Support for Achieving Results
- Setup and Management of a Big Data Environment Where Innovative Ideas are Transformed into Tangible Results

### Sharing Big Data Utilization Technologies and Success Stories

- Operation of an Online Communication Space for Technical and Business Knowledge Sharing among Big Data Platform, Centers, Demand Companies, and Experts
- Implementation of a One-on-One Matching System between Demand Companies and Expert Professionals, Facilitating Outcome-Linked Mentorship

### Development of Expert Workforce for Activating Big Data Business

- Development of Educational Programs and Content based on Big Data
   Trends and Coastal Big Data Platform Services and Data
- 2023 Education Catalog:

Coastal Data Analysis and Artificial Intelligence Education,
Coastal Big Data Resource Utilization Education,
Cultivation of Coastal Data Research Personnel Using Python

### Discovery of Demand Organizations/Companies and Development of New Business Models and Products

- Development of New Business Models and Products
   Through the Discovery of Demand Organizations/Companies and Support for Data Sharing and Utilization
- Conducting In-depth Demand Research Based on Focus Group Interviews (FGI) Targeting Potential Real Demand Users

**Optimized Data Utilization and Technical Support for Customized Purposes** 

2 • Strategies to Promote the Use of Bigdata धारा आपना अस्ति उत्तर अस्ति है। अस्ति है KIOST 한국해양과학기술원 Coast Bigdata Platform Exemplary Case Discovery/Dissemination Process Exemplary Case Discovery/Dissemination Framework Exemplary Performance **Demand Analysis** Identification Industry-Specific Utilization Analysis Model (Example) Procedure for Developing Analytical Models Definition of Analytical Objectives Analysis of Pollution Sources and Marine Information velopment of emplary Use Water Quality Change Prediction Scenarios Services Industry Data Planning and Preparation Autonomous Route Data Analysis Smart Shipbuilding ommendations for Carbon Emission Reduction Industry Formulation of Application Strategies ldentification of Demand Promotion of Expansion Through the NIA Big Companies through Data Voucher Support Program Coast Big Data Platform and . Data Platform Čonsortium, ntegrated Data Map BigSquare Union 영안 박테이터 플랫폼 Kdata Dissemination Strategy **BigSquare** envbigdate Union

16

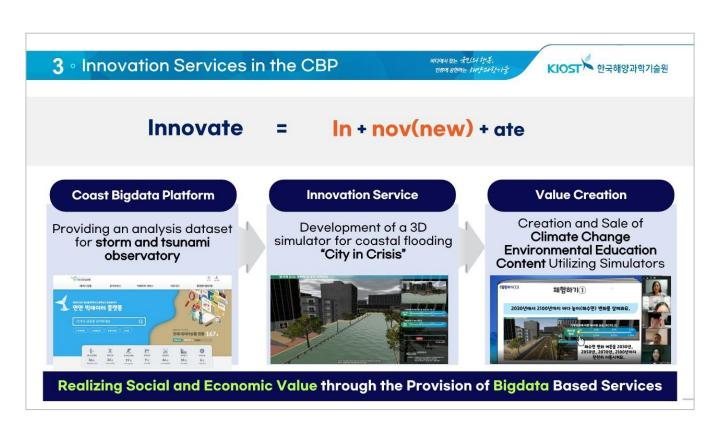
KADX

Data Open Mark

[Coast Big-Data Platform Use Case Page]

Data Voucher Support Program






바다에서 찾는 국민의 항목, 인류에 공연하는 11개투의 학기술



**Development Completed: Two Types in 2022** 

### City in Crisis

Coastal City Flooding Simulator for Climate Change



### The day of Beach Care

Coastal Revitalization Activity Community Based on Crowd Sourcing



### **Development in Progress: Two Types in 2023**

### Coast ON

Multifaceted Coastal Erosion Analysis Services



### Coast Big-Map

Coastal Bigdata Thematic Mapping Service



### 3 • Innovation Services in the CBP

바다에서 찾는 국민스의 참복, 인류에 공헌하는 참바투와 찾기술



### Coastal Erosion is an Issue that Requires Continuous Management and Response

A Growing Concern: Coastal Erosion on the Rise

The Escalating Coastal Erosion The Escalating Severity of Coastal Erosion Due to Climate Change-Induced Sea Level Rise, High Waves, and Changes in Ocean Currents





Including Haeundae, Busan, 43 Areas Classified as 'Severe' (Based on the 2021 Coastal Erosion Survey





Digital Transformation of Coastal Erosion Management







연안침식관리구역 지정

astal erosion management can only be verified in the form of reports, causing operational inconvenience



바다에서 찾는 국민스의 한복, 인류에 공헌하는 상사는 24 학기술



### Insights from Coastal Management Officials Responsible for Coastal Erosion Task



"The current management is solely **report-based**, which makes it time-consuming to retrieve past reports when issues arise. I'd also like to have access to information on factors affecting coastal erosion, such as **typhoons and storms**."



"I'd like to check erosion-related complaints immediately and record information or opinions about related issues."



"The **handover process encounters problems** every time there's a change in the responsible party."

21

### 3 • Innovation Services in the CBP

바다에서 찾는 국민스의 한복, 인류에 공헌하는 참바투와 찾기술



### Creating Service Information Based on Coastal Erosion Bigdata and Project Deliverables

### **Coastal Erosion Bigdata**

(Utilizing Geo-System Research(Ltd.) Center's Data)

Coastal Erosion Classification

Video Monitoring of Coastal Erosion

Video Monitoring for Erosion Area

Coastal Beach Sectional Area by Baseline

Coastal Beach Inlet Width by Baseline

Video Monitoring

Coastal Beach Erosion Images

### **Related Additional Data**

(Disaster Information and Reports)

Coastal Erosion Survey Project Report

Coastal Erosion Survey Spatial Information

Coastal Erosion Survey Field Photographs

Press Release on Coastal Erosion

Coastal Disaster Information (Typhoons, Heavy Rainfalls, Tsunamis, etc.)

Coastal Erosion Response Facilities and Construction

:

바다에서 찾는 국민의 함복, 인류에 공헌하는 *하바닷가* 합니술



### **Efficient Service Needed for Analyzing and Managing Coastal Erosion-Related Information**

### **Coastal Erosion History Data**

**Providing Coastal Erosion History Data** 

**Coastal Erosion Detailed** Information

Coastal Disaster Information

**Project Progress History** Information

Regional Usage **Frequency Ranking** 

**Encouraging Participation** 

Yearly/Regional **Coastal Erosion** Information Comparison

Comparison & Analysis

### **Issuing PDF Report**

**Providing Coastal Erosion Detailed** Information in Report

Paid Service Version

### **Issue Analysis**

**Providing Headline and** Issue Keyword Analysis

### **User Bulletin Board**

### **User Business Support**

- Field Photographs, Attached Reports, and Other Notes for User Task Execution
- Recording and Sharing Yearly-Related Information in User Accounts

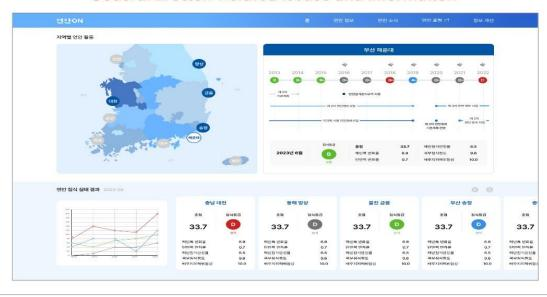
### 3 • Innovation Services in the CBP

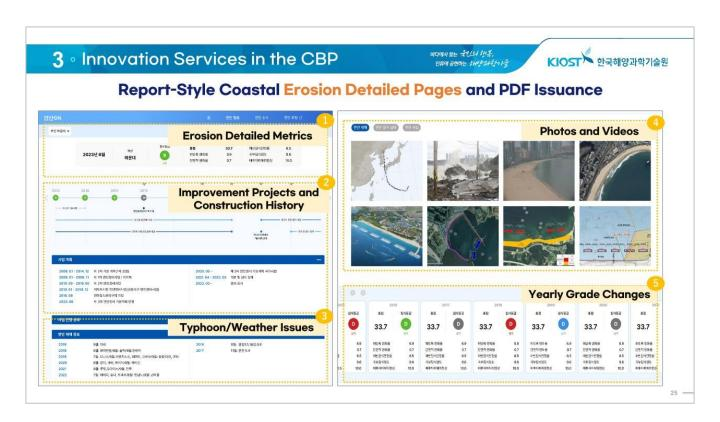
바다에서 찾는 국민스의 참복, 인류에 공헌하는 참바투와 찾기술

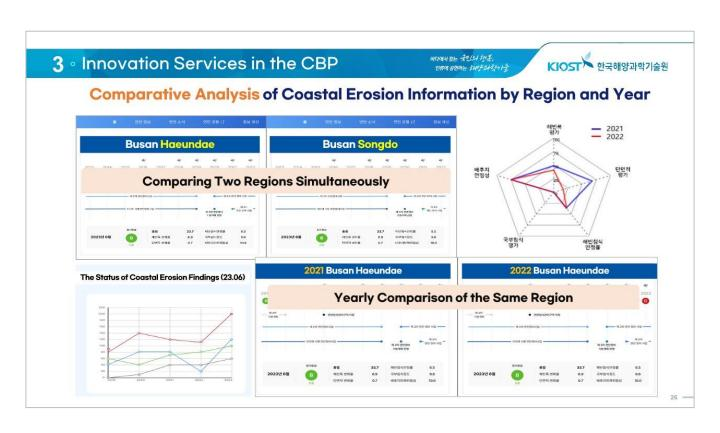
KIOST 한국해양과학기술원

### A Service for Integrated Provision of

Coastal Erosion-Related Issues and Information



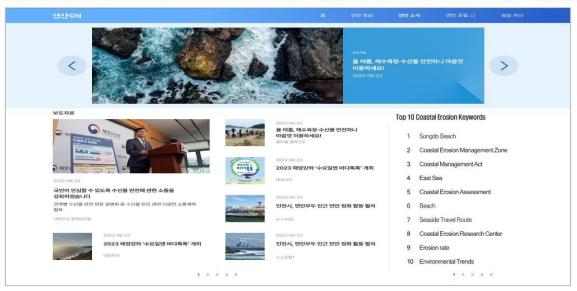




바다에서 찾는 국민의 함복, 인류에 공한하는 *남바투와* 합기술



### Provide Relevant Press Releases on Coastal Erosion for Real-time Issue Monitoring





바다에서 찾는 구인의 행복, 인류에 공헌하는 *남바투라* 학기술



27 -

### Providing Premium Account Users with Datum line Detailed Information and User Discussion Board Features

### **Search Detailed Datum Line**

### Area by Datum Line and Shoreline Width

 Provision of Information by Datum Line Number, Including Shoreline Width, Cross-Sectional Area, Shoreline Erosion Stability Rate, Local Erosion Degree, and Hinterland Damage Risk



### **User Board (Only for Official)**

### **Function to Record and Share User Opinions**

- Providing a Bulletin Board Function for Users to Record Needed Information, Reports, Field Photos, and Other Feedback
- Shareable within the same account users



바다에서 찾는 국민(의 한복, 인류에 공헌하는 상사(의 사)수



### **Key Function of Coast ON Service by Pricing Tier**



### CoastON

### 1. Search Coastal Erosion History

 Check annual coastal erosion grade changes, history information, weather and disaster information

### 2. Provide Detailed Page Report (Temporary)

- View detailed page REPORT
- Provide detailed page REPORT PDF (Basic issuance cost incurred per case)

### 3. Compare Region & Year Information (Temporary)

- Selecting Two Regions for Information Comparison
- Comparing Information for Two Different Years in the Same Region

### CoastON Premium

### 1. Search Coastal Erosion History

 Search into Annual Changes in Coastal Erosion Ratings, Historical Information, Weather, and Disaster Data

### 2. Provide Detailed Page REPORT (Unlimited)

- View detailed page REPORT
- Provide detailed page REPORT PDF (Unlimited)

### 3. Compare Region & Year Information

- Selecting Two Regions for Information Comparison
- Comparing Information for Two Different Years in the Same Region

### 4. Search Datum Line-Specific

 Search Datum Line-Specific Details by Category: Shoreline Width, Cross-Sectional Area, Erosion Stability Rate, Erosion Degree, etc.

### 5. User Board

Recording and Sharing through User Board

### 3 • Innovation Services in the CBP

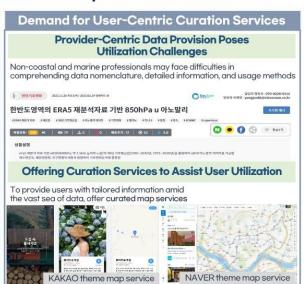
바다에서 찾는 국민(의 한국, 인류에 공한하는 1945의 학자



### Data Provision Remains Supplier-Centric, but Purposes have Diversified,

## Diversification of Coastal Activities and Industries Broadening and diversification of coastal usage result in specialized regulations and industries, leading to a wider array of purposes and methods for utilizing coastal data Coastal Leisure Coastal Safety Management Coastal tourism, leisure, ocean healing, coastal ecosystem, coastal erosion, coastal

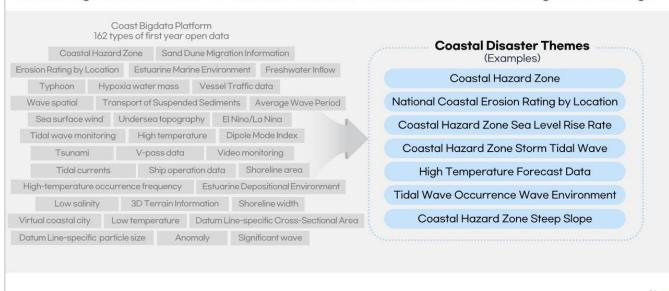
trash, blue carbon, disasters, coastal safety, climate change, etc



바다에서 찾는 국민의 한복, 인류에 공헌하는 *남바투의* 찾기술



### Selecting Data Suitable for Coastal Disaster Themes and Assembling into Package



### 3 • Innovation Services in the CBP

바다에서 찾는 국민스의 한복, 인류에 공한하는 *카바루와 작가* 수



### Fostering Data Utilization and Business Growth by Offering Thematic Coastal Maps Customized to User Interests and Purposes

### **Coastal Theme**

Coastal Big Data Thematic Map

 Selection of Coastal Theme Topics Considering User Interests and Utilization Purposes

Coastal Coastal Coastal Disasters Tourism Energy

### **Data Curator**

**Data Composition by Theme** 

- Selection and Packaging of Data Relevant to the Theme
- In 2023, the creation and production of a single type of 'Coastal Disaster' thematic map
- Review of climate change, coastal environment, and coastal safety

### Background Map

### Utilizing Background Maps for Data Integration

- Utilized as background maps in various sectors such as disasters, ports, tourism, and leisure
- Enhancing and expanding services by combining user data with thematic maps, allowing for customization to meet user needs

### **Map-Based Visualization**

View Coastal Theme Data on Map-Based Platform

- Visualize packaged data on a map-based platform
- Providing a viewer that allows data inspection without the need for data downloads
- Supports various formats such as NetCDF, CSV, and SHP

### **API Service**

### Theme Map API

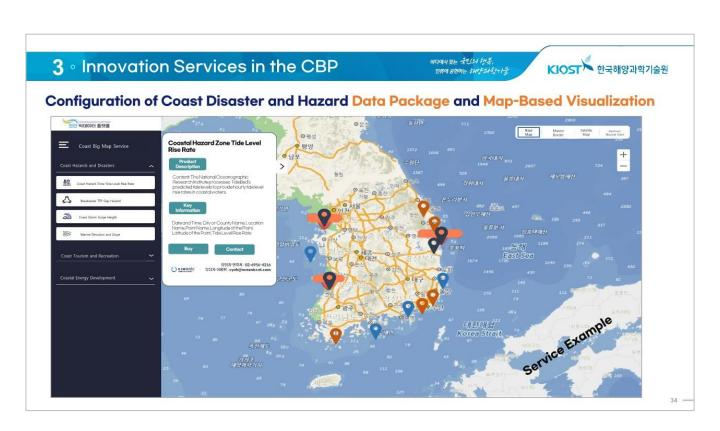
 Offering a data package structured as thematic maps of coastal disasters through an API

### Enhanced Accessibility

### Role of Priming Water

 Role of priming water for enhancing accessibility and building a business model through thematic maps






바다에서 찾는 국민의 함복, 인류에 공헌하는 *하바닷가* 합니술



### Expansion of Customized Theme Map Production and Provision of Free/Paid Services by Tiers



















- [Free] Data Viewer: Viewer Provided as a Data Visualization Service for Configuring Theme Maps.
- [Conditional Paid]: Offering Background Map API Service Based on Theme Map Data (Non-commercial Use: Free, Commercial Use: Paid)
- [Paid] Customized User Maps: Support for Creating Customized User Maps by Combining User Data.

### 3 • Innovation Services in the CBP

비디에서 찾는 국민의 한복, 인류에 공헌하는 *남바투와* 학기술



Selling subscription-based services to coastal management local governments and expanding service coverage nationwide

Innovative Service: Coast ON







Category







Registration



Payment of subscription fees

Provision of

paid services



- Service provided through organization-specific account issuance, with an annual subscription fee of 3 million won per account (example).
- Expanding nationwide services targeting 74 coastal management local governments to increase revenue.

  283 coastal business zones in 11 metropolitan cities and provinces nationwide (coastal conservation and eco-friendly coastal projects).
- Upon request, building a database using local government data and developing additional support functions (separately costed).

비디에서 찾는 국민(의 한복, 인류에 공헌하는 *테바루와* (기) 술



Comprised of Free services for Non-Commercial purposes and Paid services for Commercial purposes.



- Offering theme maps for free, with partial paid services applied when users require custom environments and data integration.
- Providing temporary free access to the service to offer users an experience, and then encouraging them to switch to paid services.



137

### 4 • Future Plans for Self-Sustainability

바다에서 찾는 국민(의 행복, 인류에 공연하는 상바투의 학자기술





After 2025

Self-Sustainability

### 2024

### Activation



2022

### **Establishment**

- Collect data, perform analysis
- Establishment of distribution service to create data open environment with platform and center
- Configuration of big data environment


### 2023

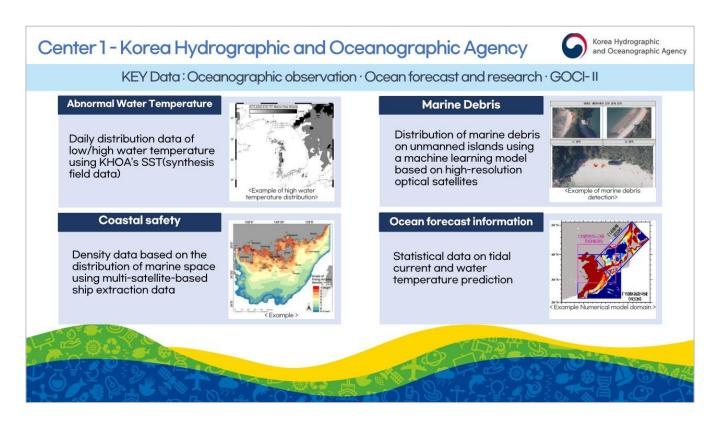
- Advancement of
- Enhancement of distribution functions, including customized products and attracting voluntary data center
- Enhancement of data analysis capabilities
- Development of innovative services based on a business model
- Discovery of outstanding coastal bigdata utilization cases
- Coming up with the foundation for service expansion and continuous operation
- Securing a foundation for self-sustainability by preparing new services and acquiring multiple distribution channels
- Expanding services through multiple distribution channels by increasing the number of demand companies
- Establishing a coastal big data market and promoting demand from organizations
- Diversification of services, including the introduction of new services, provision of customized data, and consulting products
- Enhancing self-sustainability through policy support


Diversifying Revenue/Income Structure and Enhancing Stability in Coastal Big Data Platform

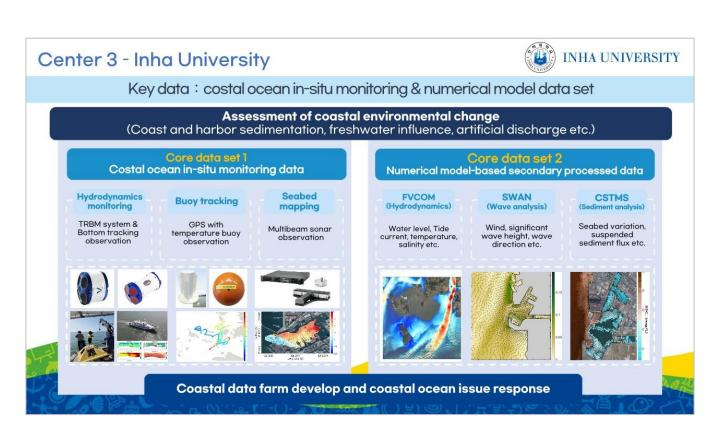
39

# Symposium | Seoul, South Korea | OCT 31 ~ NOV 2, 2023 Thank You. Contact: cylee82@kiost.ac.kr









### Center 4 - Marine Information Technology Corp



Coastal Disaster Section

- Organization Name: (Lead Organ.) Marine Information Technology Corp (Participating Organ.) Coast and Ocean Technology Research Institute
- Center Introduction: Big Data Analysis and Information Provision for Coast Risk Assessment
- Key Data: Tsunami, Surge, Ocean Wind, Wave, Overtopping, Typhoon

### **Key Business Areas**

- Numerical modeling of ocean currents, sediment transport, Suspended Sediment Dispersion, and seawater exchange rates.
- Numerical modeling of wave transformation and tranquility.
- Modeling and coastal structural risk assessment for storm surges and tsunami events.
- Evaluation of marine renewable energy and assessment of power plant recycling.
- Development of ocean prediction systems, coastal disaster prevention systems, and marine artificial intelligence models.
- Development of image data analysis technologies, marine big data analysis, artificial intelligence learning data, and software development.

### **Roles of Each Implementing Organ**



- · Building of Sea Surface Wind and Sea Level Data
- · Building of Tsunami and Surge Data
- Building of Overtopping Monitoring Data
- Building of Wave and Wave Environmental Analysis Data
- · Building of Typhoon Information Data



- · Building of Wave observation Data
- · Building of Wave Environmental Analysis Data
- **Building of Typhoon** Information Data

### Center 4 - Marine Information Technology Corp



### List of Key Data

### **Sea Surface Wind Dataset**

- 5km Spatial Resolution Long-Term Sea Surface Wind
- Frequency-Based Sea Surface Wind for Coastal Meteorological Stations on the West, South, and East
- Coasts Dataset Frequency-Based Sea Surface Wind with 5km Spatial Resolution for the North, South, and East Seas on Hindcast

### Tsunami Dataset

· Hypothetical Tsunamis on the East Coast Dataset

### **Surge Dataset**

- Tidal observations Storm Surge Analysis Dataset
- Storm Surge by Scenario Dataset Storm Surge Hindcast based Asymmetric Typhoon
- Characteristics Dataset
  Frequency-Based Coastal Tide Level Dataset with Intervals
  of 1km for the West, South, and East Coasts

### **Sea Level Dataset**

Frequency-Based Sea Level for Tidal observations on West, South, and East Coasts Dataset

### Ocean

Equipment



NeuralNetwork)



Numerical

### Generating Data for Coastal Disaster Response through Hindcast, Analysis, Prediction, and Detection



### **Overtopping Monitoring Dataset**

- CCTV-Based Wave Monitoring Dataset
- Wave Environment Analysis on Overtopping Dataset

### **Wave Dataset**

- Offshore and Coastal Wave Observation Dataset
- Offshore and Coastal Frequency-Based Wave Dataset Storm Wave byScenario Dataset

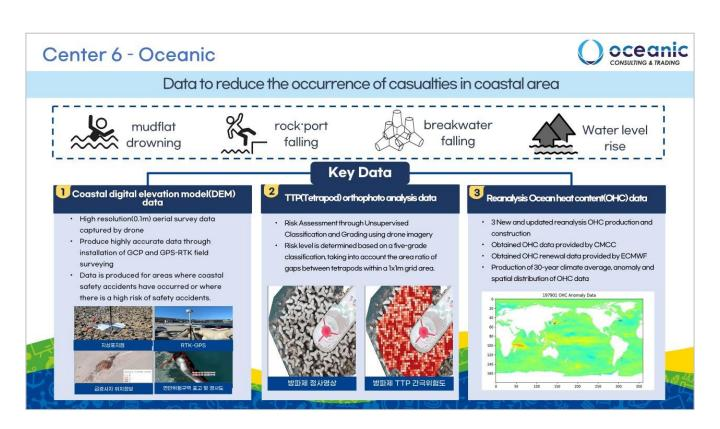
### 7 Wave Environmental Analysis Dataset

- Long-Term wave Hindcast Over Korean Peninsular Dataset
- High Wave Event Dataset by Ports Coastal Wave Risk Index Dataset
- Wave Energy Distribution Over Korean Peninsular Dataset
- Wave energy Resources Over Korean Peninsular Dataset Wave Power Resources Analysis Over Korean Peninsular

### **Typhoon Information Dataset**

- Typhoon Statistical Analysis by Ports Dataset
- Non-Typhoon Statistical Analysis Dataset
- Future Typhoon Information Considering Climate Change

### B&T Center 5 - BNT Inc. & Neighbor System Inc. Key Data: Satellite-based Sea Surface Temperature(SST) Analysis Data Anomaly analysis of SST based on 30-year average Long-term SST data From 10 OverseasOrganizations 55,614 cases to be produced as of the end of 2023 Data Name Qty AVHRR OISST 4,774 2 CMC SST (0.1) 3.193 National Centers for Environmental Information 3 DMI OISST 4,163 4 GAMSSA SST 5,902 Remote Sensing Systems ■ N 5 NAVO KIO SST 2.181 Canadian Meteorological Centre MUR SST (0.25) 6 8,059 MW IR OISST 9.430 **Danish Meteorological Institute** (DMI) 8 MW OISST 8,152 OSPO SST 3,737 NOAA OFFICE OF SATELLITE AND PRODUCT OPERATIONS 10 OSTIA SST 6.023 High-SST Rating podaac Total 55,614 Sealce Null Data



### Center 7 - GeoStory

### **GEOSTORY**

### Key Data: Coastal Erosion Monitoring using LIDAR, Underwater Facilities

### 3 types of Mooring facilities Dataset



- Installation of mooring facilities due to the shallow depth of water causing a lot of stranding
- · Providing shortest-distance mooring facilities
- Use it as data for various institutions
- Equipped with ship GPS plotter and fishing application

### 6 types of coastal erosion Dataset





- Survey are conducted on 6 places with D grade coastal erosion (2times)
- · Survey using LIDAR and process the data (\*.txt)
- Supporting coastal erosion policies and research





### Center 7 - GeoStory



### Key Data: Underwater Facilities, Red Tide Statistical Data by GOCI-II

### 2022~



- Plan to achieve 25% of renewable energy generation by 2030
- More than 90% of new facilities will be supplied with clean energy such as wind power and solar power.
- Underwater facilities are difficult to detect, so damage occurs mainly during anchoring or trawl fishing.
- Information on about 900 underwater facilities



- Red tide causes enormous property damage to coastal fisheries.
- Collect Red tide-related products observed with GOCI-II (2022-2023)
- Production of daily statistical data by 30"x30" grid
- Partial opening of Q1-3 2022 data

### Center 8 - ElecOcean



Key data: Marine Wind(ERA5 reanalysis, climate average),

Marine Debris(high-risk marine debris that affects ship navigation and the marine environment.)

### **Marine Wind Climate Averages**

- Marine Wind Climate Average Data
- Elecocean Co., Ltd. specializes in building systems that utilize various data in the marine and environmental fields and possesses technologies in various linkages such as collecting and processing core data
- Through Copernicus CDS (Climate Data Store), we collect and process ERA5 reanalysis data to produce and secure core marine wind data

### Marine Debris

- Marine Debris Data
- The Our Sea of East Asia Network (OSEAN) provides marine litter data on quantitative changes and spatial distribution of items through beach litter monitoring surveys over the past 15 years.



<Obtaining Marine Wind Climate Average Data>



<Beach Litter Monitoring Survey Data>

### Center 9 - GeoSystem Research



Key Data: Coastal erosion (beach area, sediments, erosion grade, etc.), Ocean (circulation, wave) reanalysis, Typhoon/Strom surge data

# Line Dataset Line data of beach, section, particle size, facility, etc., at 360 places (3 new + 5 updated = 8 types produced) Survey line location Survey line location Beach cross-sectional survey Survey line location Survey line location Survey Beach cross-sectional survey Seach width and cross-sectional area of each line Line Dataset: 3 new and 5 updated data types produced

### Sandy beach videos/beach width/erosion grade at 40 places (2 new + 4 updated = 6 types produced) 3 minute averaged images of each camera (100 min interval) 4 minute averaged images of each camera (100 min interval) 5 minute averaged images of each camera (100 min interval) 6 minute averaged images of each camera (100 min interval) 7 minute averaged images of each camera (100 min interval) 8 minute averaged images of each camera (100 min interval) 9 minute averaged images of each camera (100 min interval) 10 minute averaged images of each camera (100 minute averaged im

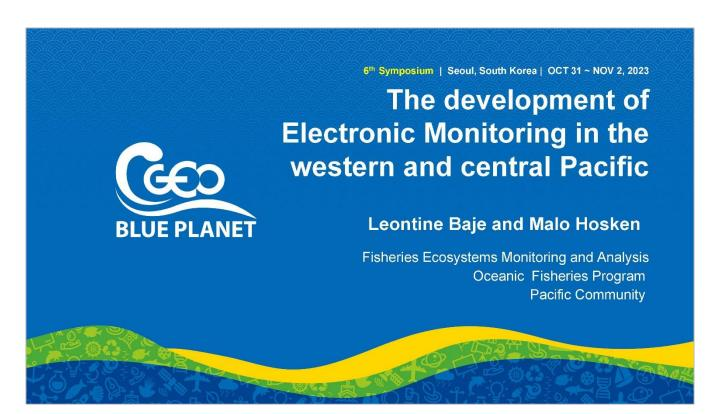
### 

Statistical analysis and ocean reanalysis: 5 new data types

144

Erosion-Deposition analysis result: 1 new data type produced

#### Center 10 - NSONESOFT Key Data: Ship Operation Data, Ship Navigation Data, Ship Convergence Data, Fishing-ship Location & Resource Data Navigation alarm & warning Data Ship Route-based Carbon emission data (Lte) fishing ship convergence data Based on fuel consumption by engine + Operating distance (1 set) For ship safety and Commercial LTE based international operation assistance (4 sets) location & resource data (4 sets) Navi Alarm/Warning Info. Air pollutant emissions E=ΣFC×EF CO NO × SO × 573.9 LTE & Ship Environment Survey Completed research on power devices(onboard/outboard) of small-medium vessels Navi Alarm Data Navi Alarm Data · Incheon/Pyeongtaek Completed defining emission coefficients by ship power/fuel used - Established standards by referring to domestic and international policies and research data Taean/Boryeong, Gunsan, Mokpo, Wando, Yeosu (Completed)



#### **Outline**

- What data is needed
- What is electronic monitoring
- · Why electronic monitoring is important
- Progress and outcome of trials
- Advantages and challenges
- Progress towards implementation
- Summary

6th Symposium | Seoul, South Korea | OCT 31 ~ NOV 2, 2023



Solomon Islands Senior Observer Harold Vila reviewing EM records.

lmage credit: Malo Hosken – SPC

# Managing tuna fisheries in the WCPO. What we need to know.

#### **Primary information**

- Species / catch totals
- Catch and vessel position
- Vessel activity
- · Length of fish
- Biological samples
- Verify that fishing was done according to regulations

#### Sources

- Vessel's logsheet
- Vessel Monitoring systems
- Fisheries Observer
- Unloading data
- · Transhipment monitoring
- · Independent research





The Pacific Community's role – regional scientific service provider supporting national fisheries administrations of Pacific Island countries and territories.

Electronic monitoring (EM) is the use of equipment such as cameras, sensors on a vessel to record video footage of fishing activities to be reviewed by EM analysts.



Installation

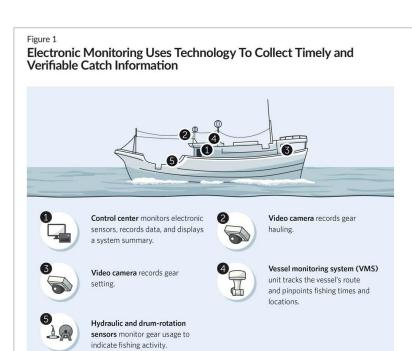


Collection/Recording



**Analysis** 

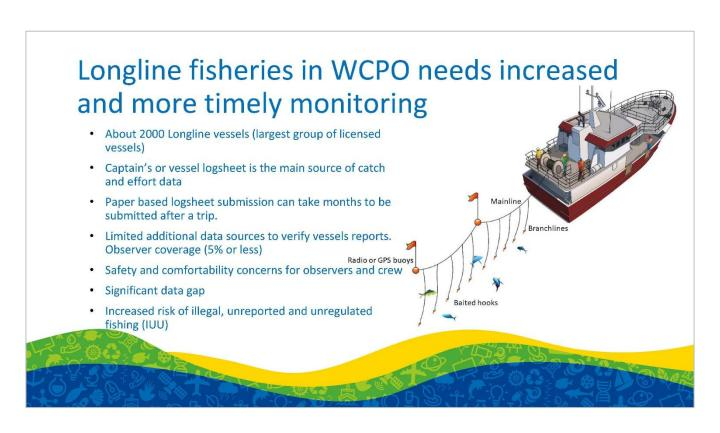
Photos credit: Dan Gilmete FSM NORMA





Source: https://fisheriesem.com/

© 2019 The Pew Charitable Trusts



#### EM trials in 6 countries and 2 territories since 2014

#### Country level

- Built data review centres
- Trained and developed EM data analysis capacity
- Produce EM data
- Test the data transmission process
- Exposure to Artificial Intelligence and machine learning development

#### Regional (Pacific Community & Pacific Islands Forum Fisheries Agency)

- Draft regional minimum data fields
- Interim guidelines for EM standards, specifications and procedures
- Draft JSON format for data transmission
- EM data repository

#### **ADVANTAGES**


- Greater species composition
- Better reporting of species of special interest (notably sharks and rays)
- · Ability to review species identification
- Provides data for verification and validation
- · Timely and high precision catch data
- Improves stock assessments and fisheries management
- Addresses longstanding data gap
- Supports ecosystem and climate change modelling
- Supports sustainability certification for industry
- · Allows participation of women

#### **CHALLENGES**

- · Initial cost and resource is high
- Sustainable funding post trials
- Industry cooperation
- · Poor footage due to weathering
- · Extensive review time for long trips
- · EM cannot collect all observer data fields
- · Data quality to be improved
- Crew privacy
- Implementing EM in the high seas

### **Opportunities**

- · EM for transhipment monitoring
- Port monitoring
- Advancement in technology reduce cost
  - · Artificial intelligence
  - · Wireless transmission of data
- Regional image library database to support the development of Artificial Intelligence
  - Be a tool developed by PICTs for use by EM service providers



EM analyst in the Federated States of Micronesia, Caleson Smith reviewing EM footage using Satlink review software.

Photo Credit: Dan Gilmete – FSM NORMA

## **Progressing forward**

- Continue trials exploring service providers, develop national objectives for EM, infrastructure, policies and regulations etc
- Progress collective agreement on regional standards and processes
- Strengthen industry engagement



View from EM camera on a vessel docked in Pohnpei, Federated States of Micronesia. Photo Credit: Dan Gilmete – FSM NORMA

# Implementing E-monitoring in WCPO Longline fisheries

- Compliments existing data collection processes (logsheets, obsever data, unloading's data) and addresses a significant data gap.
- Leads to timely data for stock assessments and other regional and national assessments such as for climate change modelling.
- Strengthens food security, livelihoods, and long-term economic gains.



# Plenary session III

: Introduction to K-MSP



DR. Hee-Jung Choi
Korea Maritime Institute

Hee-Jung Choi is a research fellow at the Marine Research Division of the Korea Maritime Institute (KMI). She earned her Ph.D. in geography and geographical information systems from Kyung Hee University in South Korea. During her tenure at KMI, she has played a key role in the development of national coastal and marine policies, as well as the formulation of various management plans at both national and local levels. Her current focus involves the development of national policies related to marine spatial planning (MSP), coastal management, and marine environment management. Additionally, she actively participates in activities related to the national coastal basic survey and the development of coastal information systems. Notably, she has been instrumental in introducing MSP in Korea, leading MSP research efforts since 2011. Recently, her interests have extended to coastal and marine spatial management and planning, tools for ecosystem-based marine spatial management (such as spatial decision support systems), and ocean sustainability assessment.

Email: chj1013@kmi.re.kr



Ph.D. Myeong-Won Kim

# **Head of the Department of Marine Spatial Convergence at GeoSystem Research Corp.**

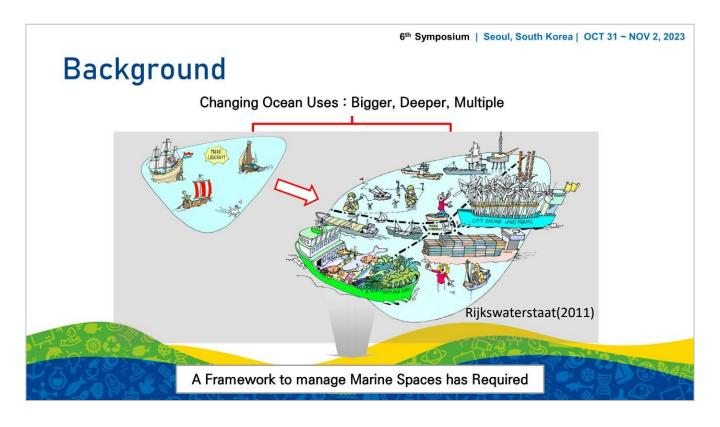
Myeong-Won Kim earned his Ph.D. in the Department of Ocean Engineering at Chonnam National University in 2014. His Ph.D. research focused on assessing the environmental impact of thermal effects emanating from power plants and delved into modeling techniques to enhance prediction accuracy in response to these effects.

Currently, Ph.D. Kim serves as the head of the Department of Marine Spatial Convergence at GeoSystem Research Corp, actively engaging in various aspects of ocean engineering. His primary expertise lies in identifying the potential for marine activities through the integration of marine and meteorological forecast information.

With 18 years of experience in the marine environment and numerical modeling analysis, he plays a crucial role in generating essential data for natural disaster response and in formulating marine spatial management policies, drawing from coastal information and climate change data.

Email: mwkim@geosr.com





## Types and Objectives of MSPs

Type of planning	Key objective	Types of planning documents
Information-based planning	The principal objective of this type of MSP is to identify marine resources (including their mapping), and to assess their robustness(sensitivity analysis) along with associated pressures and demands.  Conflict analysis is also part of the objectives, as well as risk analysis (planning actions in the event of threats).	Studies     Spatial analyses     Reports     Conflicts matrixes     Risk maps
Strategic and vision- based (indicative) planning	The principal objective is to inspire other actors that are shaping spatial development through their actions.  Spatial planning has no or insufficient authority over these actors and is therefore unable to enforce desirable actions	Pilot plans Cenarios Visions, Strategies Other policy-related documents of the indicative character
Regulatory planning	Planners have causative power resulting from legal regulations or economic instruments and can enforce desirable actions. The plan is a means of implementing publicly agreed objectives and priorities - for example, in relation to using marine resources, environmental protection or limiting conflicts.	Plans in the character of a local law Other binding documents of this type

6th Symposium | Seoul, South Korea | OCT 31 ~ NOV 2, 2023 **Development of MSP Urban Planning Coastal Planning** Marine Spatial Planning Integrated Land Uninhabited Coastal Marine Islands (ICM) (Habited Islands) Management FF7 > Erosion & Natural Coastline Management > Fisheries Management Marine Ecosystem Management Disaster Risk Management > Coastal & Marine Protected Areas > Marine Spatial Usage & Exploitation Management > Public Waters Use & Reclamation > Ports Development and Management 2nd Generation (~2007) 3rd Generation (~2015) 4th Generation (~2022) Rev. of Coastal Management Harbor Act (1967) Coastal Management Act Marine Spatial Planning and Management Act (2019) Act (2009) Public Waters Management and Reclamation Act (2010) 19~'21 Planning and 5~10 years for One generation completion

## History of MSP Establishment

**2015** Adoption of the Policy Re-arrangement Strategy for the Integration of MSP Concerns into Institutional Discourse

**Formation of Collaborative Teams**: Ministry of Ocean & Fisheries, Government-Funded Research Institutes (KMI, KIOST), along with Public Institutions and Private Companies Specializing in Relevant Technologies. The Comprehensive Planning Process has led by KMI.

Commencement of Pilot Projects to Ensure Successful Re-arrangement: 2.5 years.

2017 Incorporation of the "Establishment of an Integrated Marine Spatial Management System" into the Domestic Policy Agenda

2018 Development of MSP Planning Roadmap and Formulation of MSP Plans for Two Regional Areas (Busan, Gyeongnam)
Enactment of the Marine Spatial Planning and Management Act

2019 Creation of the Initial 10-Year MSP Framework Plan Outlining Long-Term Policy Direction
Drafting of MSP Management Plans for Six Regional Areas (Gyeonggi, Incheon, Ulsan, Jeonnam, Jeju, and South Exclusive Economic Zone)

Formulation of MSP Management Plans for Two Additional Regional Areas (Chungnam, Jeonbuk) Implementation of MSP Management Plans for the Busan Region

Development and Implementation of MSP Management Plans for a Total of Eleven Regional Areas

2023 Promotion of Advancement in MSP Framework & Management Plans

6th Symposium | Seoul, South Korea | OCT 31 ~ NOV 2, 2023

#### 5W1H of MSP in RO Korea

2015 Adoption of the Policy Re-arrangement Strategy for the Integration of MSP Concerns into

Institutional Discourse

Why

Formation of Collaborative Teams: Ministry of Ocean & Fisheries, Government-Funded Research Institutes (KMI, KIOST), along with Public Institutions and Private Companies Specializing in Relevant Technologies. The Comprehensive Planning Process has led by KMI.

Commencement of Pilot Projects to Ensure Successful Re-arrangement: 2.5 years.

2017 Incorporation of the "Establishment of an Integrated Marine Spatial Management System" into the Domestic Policy Agenda

2018 Development of MSP Planning Roadmap and Formulation of MSP Plans for Two Regional Areas (Busan, Gyeongnam)

Enactment of the Marine Spatial Planning and Management Act

2019 Creation of the Initial 10-Year MSP Framework Plan Outlining Long-Term Policy Direction
Drafting of MSP Management Plans for Six Regional Areas (Gyeonggi, Incheon, Ulsan, Jeonnam, Jeju, and South Exclusive Economic Zone)

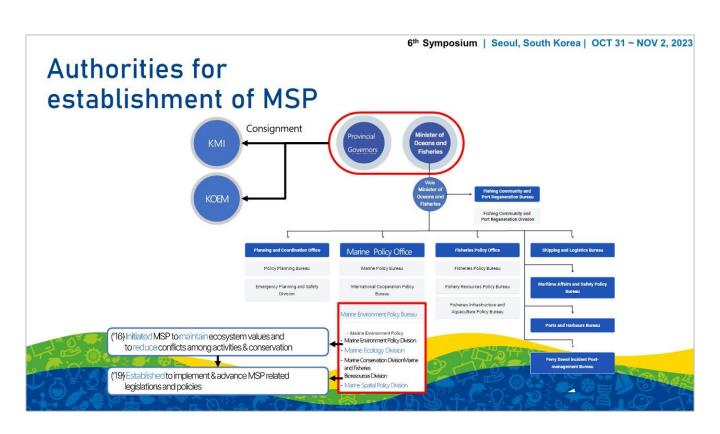
Formulation of MSP Management Plans for Two Additional Regional Areas (Chungnam, Jeonbuk)
Implementation of MSP Management Plans for the Busan Region

Development and Implementation of MSP Management Plans for a Total of Eleven Regional Areas

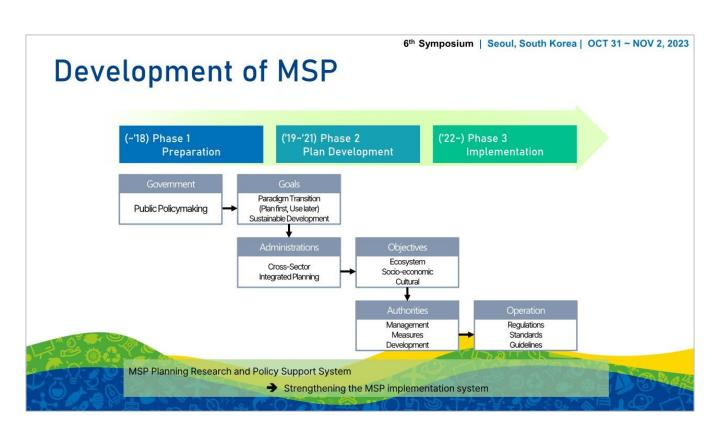
2023 Promotion of Advancement in MSP Framework & Management Plans







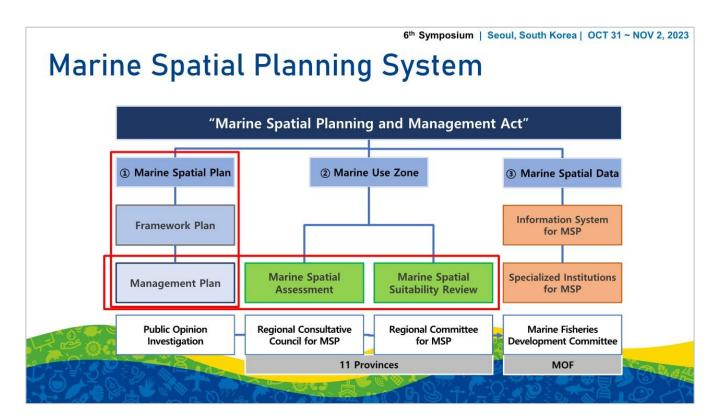







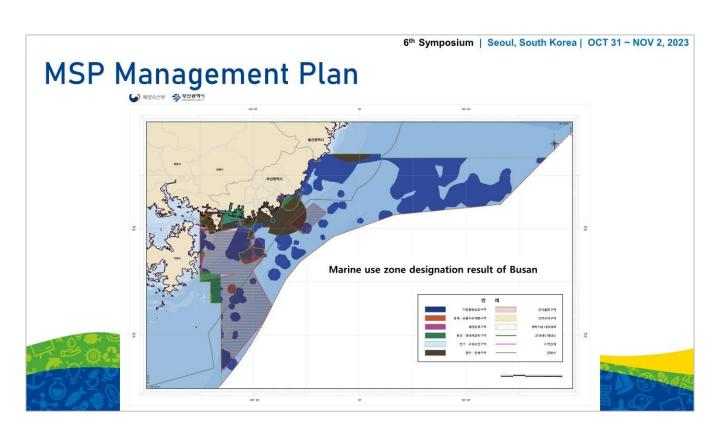
### 5W1H of MSP in RO Korea

2015 O Adoption of the Policy Re-arrangement Strategy for the Integration of MSP Concerns into Institutional Discourse Formation of Collaborative Teams: Ministry of Ocean & Fisheries, Government-Funded Research Institutes (KMI, KIOST), along with Public Institutions and Private Companies Specializing in Relevant Technologies. The Comprehensive Planning Process has led by KMI. Commencement of Pilot Projects to Ensure Successful Re-arrangement: 2.5 years. Incorporation of the "Establishment of an Integrated Marine Spatial Management System" into the 2017 **Domestic Policy Agenda** Development of MSP Planning Roadmap and Formulation of MSP Plans for Two Regional Areas 2018 (Busan, Gyeongnam) Enactment of the Marine Spatial Planning and Management Act Creation of the Initial 10-Year MSP Framework Plan Outlining Long-Term Policy Direction Drafting of MSP Management Plans for Six Regional Areas (Gyeonggi, Incheon, Ulsan, Jeonnam, Jeju, and South Exclusive Economic Zone) Formulation of MSP Management Plans for Two Additional Regional Areas (Chungnam, Jeonbuk) Implementation of MSP Management Plans for the Busan Region Development and Implementation of MSP Management Plans for a Total of Eleven Regional **2023** • Promotion of Advancement in MSP Framework & Management Plans





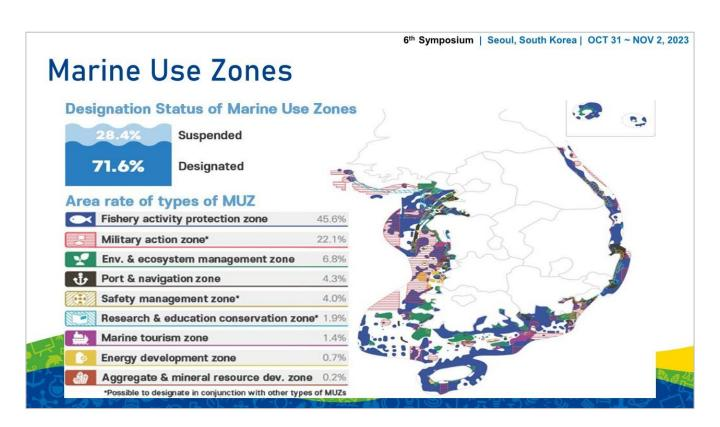




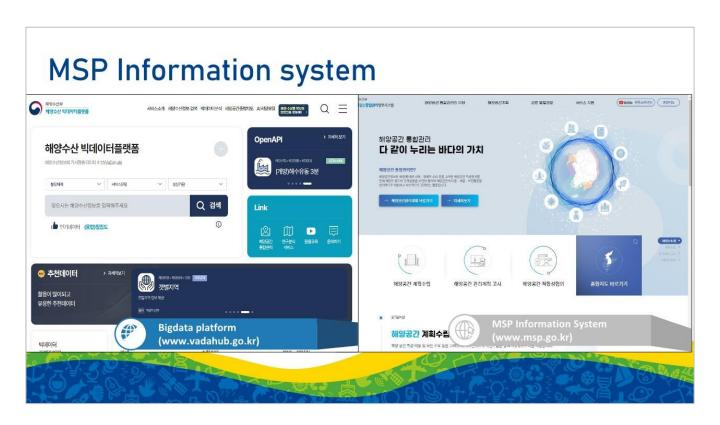


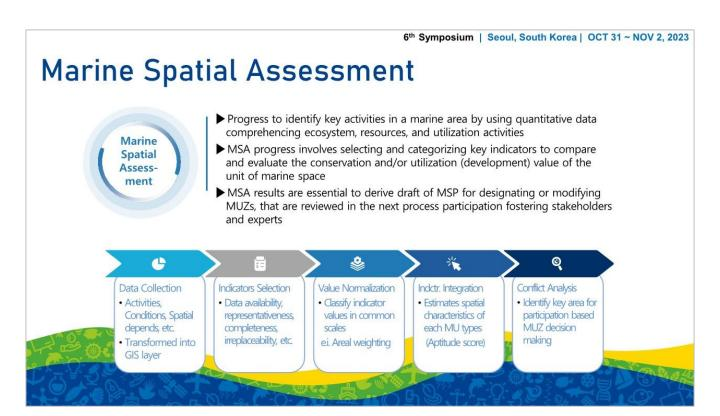
#### 5W1H of MSP in RO Korea


2015 O Adoption of the Policy Re-arrangement Strategy for the Integration of MSP Concerns into Institutional Discourse Formation of Collaborative Teams: Ministry of Ocean & Fisheries, Government-Funded Research Institutes (KMI, KIOST), along with Public Institutions and Private Companies Specializing in Relevant Technologies. The Comprehensive Planning Process has led by KMI. Commencement of Pilot Projects to Ensure Successful Re-arrangement: 2.5 years. 2017 Incorporation of the "Establishment of an Integrated Marine Spatial Management System" into the **Domestic Policy Agenda** 2018 Development of MSP Planning Roadmap and Formulation of MSP Plans for Two Regional Areas (Busan, Gyeongnam) Enactment of the Marine Spatial Planning and Management Act 2019 Creation of the Initial 10-Year MSP Framework Plan Outlining Long-Term Policy Direction Drafting of MSP Management Plans for Six Regional Areas (Gyeonggi, Incheon, Ulsan, Jeonnam, Jeju, and South Exclusive Economic Zone) Formulation of MSP Management Plans for Two Additional Regional Areas (Chungnam, Jeonbuk) Implementation of MSP Management Plans for the Busan Region Development and Implementation of MSP Management Plans for a Total of Eleven Regional Areas 2023 Promotion of Advancement in MSP Framework & Management Plans Where











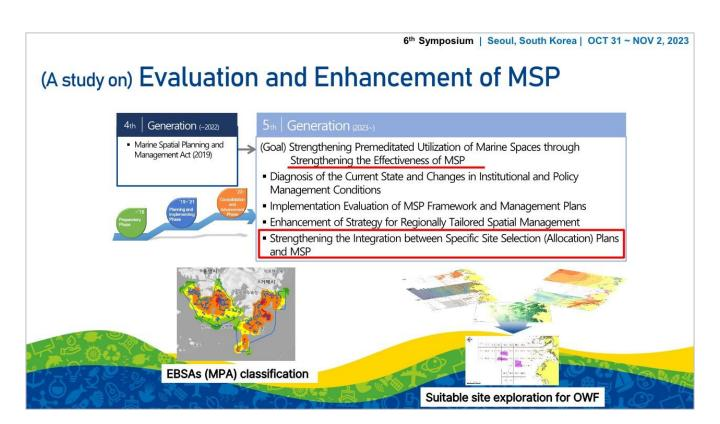
### Marine Spatial Suitability Review



6th Symposium | Seoul, South Korea | OCT 31 ~ NOV 2, 2023

#### 5W1H of MSP in RO Korea

2015 O Adoption of the Policy Re-arrangement Strategy for the Integration of MSP Concerns into Institutional Discourse Formation of Collaborative Teams: Ministry of Ocean & Fisheries, Government-Funded Research Institutes (KMI, KIOST), along with Public Institutions and Private Companies Specializing in Relevant Technologies. The Comprehensive Planning Process has led by KMI. Commencement of Pilot Projects to Ensure Successful Re-arrangement: 2.5 years. 2017 Incorporation of the "Establishment of an Integrated Marine Spatial Management System" into the **Domestic Policy Agenda** 2018 Development of MSP Planning Roadmap and Formulation of MSP Plans for Two Regional Areas (Busan, Gyeongnam) Enactment of the Marine Spatial Planning and Management Act 2019 Creation of the Initial 10-Year MSP Framework Plan Outlining Long-Term Policy Direction Drafting of MSP Management Plans for Six Regional Areas (Gyeonggi, Incheon, Ulsan, Jeonnam, Jeju, and South Exclusive Economic Zone) Formulation of MSP Management Plans for Two Additional Regional Areas (Chungnam, Jeonbuk) Implementation of MSP Management Plans for the Busan Region Development and Implementation of MSP Management Plans for a Total of Eleven Regional Areas 2023 Promotion of Advancement in MSP Framework & Management Plans





# List of ongoing MSP related studies in RO Korea

	Organization	Goals
Enhancement of MSP Framework Plan	Korea Maritime Institute	Strengthening Premeditated Utilization of Marine Spaces through Strengthening the Effectiveness of MSP
	Korea Marine Environment Management Corporation	Establishment of Institutional System to Support MUZ based Local Government-Led MSP and Management
Marine Jurisdictional Zonation System	Korea Maritime Institute	Exploration of Maritime Jurisdictional Boundaries and Investigation of Marine Cadastre Adoptation Strategies
Marine Spatial Monitoring	Korea Marine Environment Management Corporation	Development of Spatial Data, Statistics, and Metrics for Efficient Ocean Spatial Management
	Korea Electric Power Research Institute	Identification of Suitable OWF Sites Considering economic feasibili Environmental Sustainability, and Social Acceptance based on Data and Stakeholder Engagement
	Korea Marine Environment Management Corporation	Development of OWF Location Information Map and OWF Feasibility Evaluation Assessment Guidelines
Assessment for Marine Ecology and Usage in National Parks	Geosystem Research	Proposal of Specific Management Plans for Offshore and Coastal National Parks through Spatial Ecological and Utilization Data Analysis


Enhancing MSP Cooperation in Asia

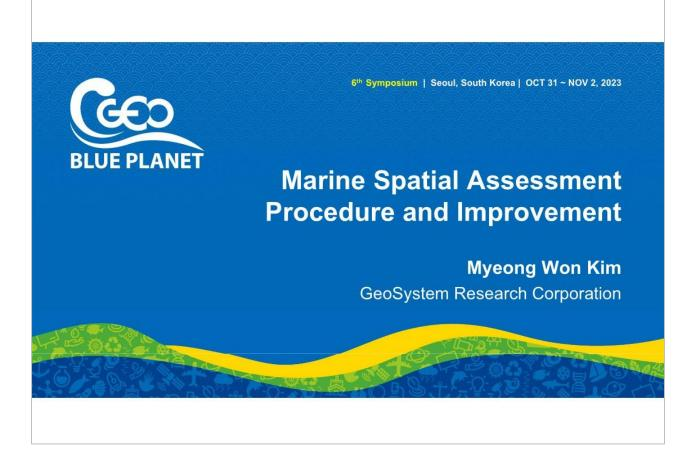
Transboundary MSP: Korea, China, Japan, Russia

Cooperation for Regional Joint Ocean Management

MSP Cooperation in Asia

Support for MSP Development and Coherent Management

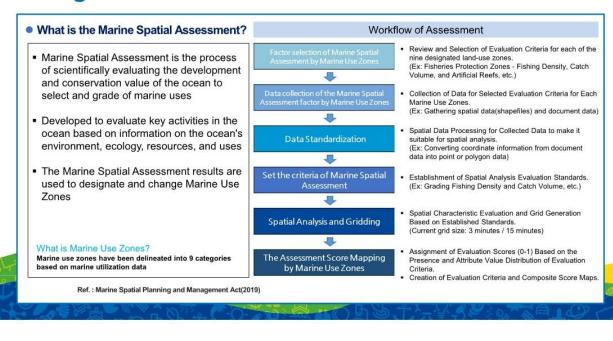




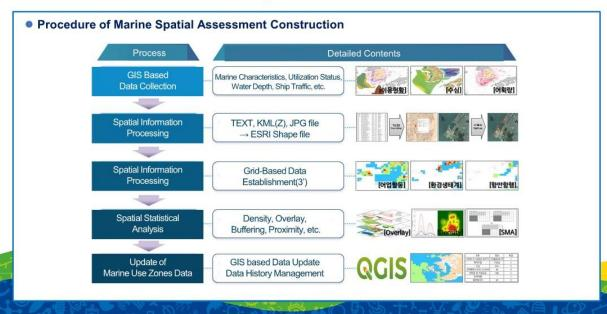
#### **Outline**

- 1. Background
- 2. Marine Use Data Collection and Spatial Information
- 3. Marine Spatial Assessment Procedure
- 4. Marine Spatial Assessment Results
- 5. Marine Spatial Assessment Improvement
- 6. Concluding Remarks

#### **Background**



#### **Data Collection and Spatial Information**

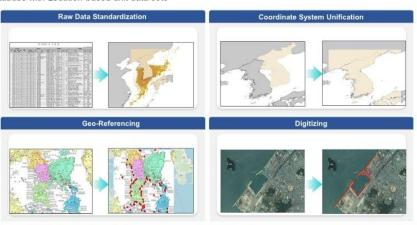


#### **Data Collection and Spatial Information**

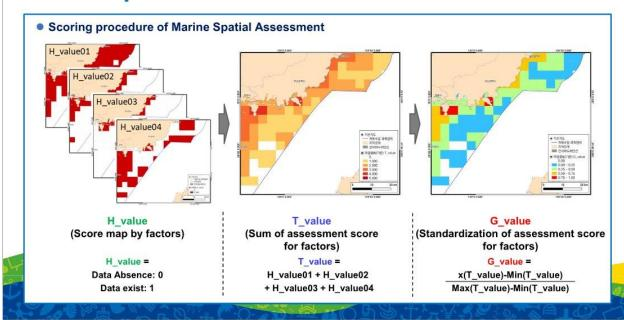


#### **Data Collection and Spatial Information**

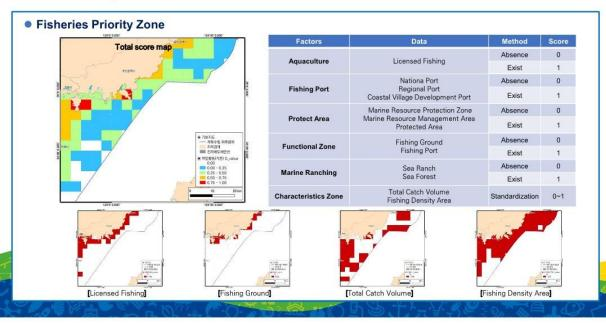
- Make a spatial data of Marine Spatial Assessment Data
  - Data collection in various forms such as vector, raster, text, and images
  - · Creating standardized spatial information through spatial data processing and mapping based on QGIS
  - · Creating a Database with Location-based unit data sets



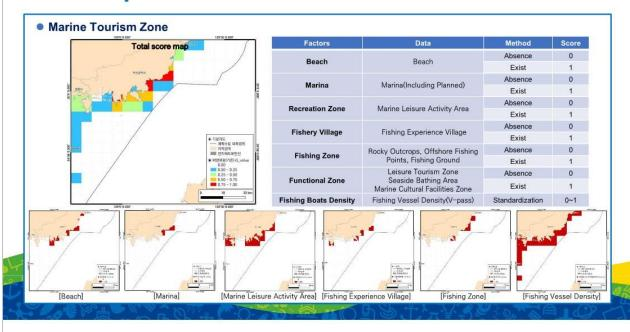
## **Marine Spatial Assessment Procedure**



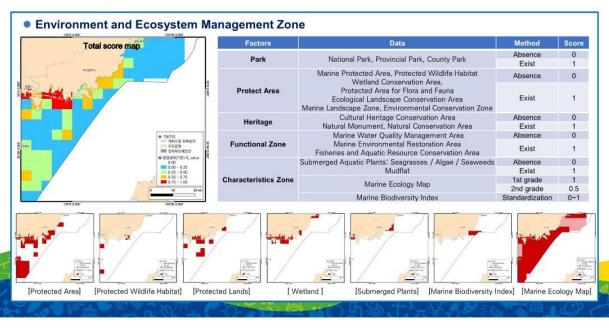
## **Marine Spatial Assessment Results**



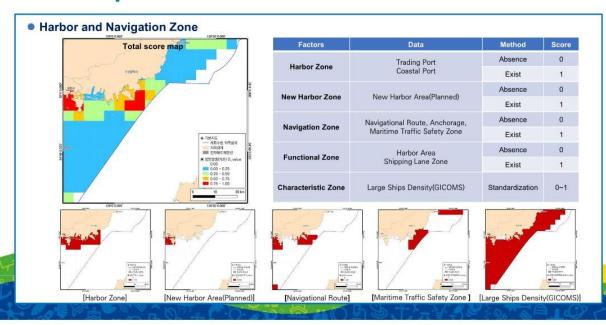
#### **Marine Spatial Assessment Results**



## **Marine Spatial Assessment Results**

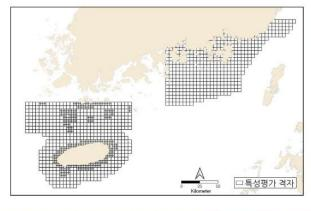


## **Marine Spatial Assessment Results**



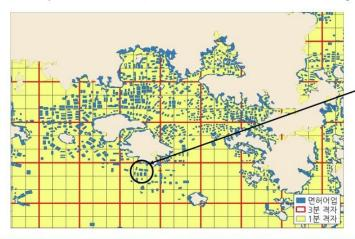
## **Marine Spatial Assessment Improvement**

- Target area of Marine Spatial Assessment planning
  - A grid of 3'x3' (approximately 5km) is used to produce marine spatial analysis and assessment maps
  - A grid of 1.5'×1.5'(under 10m depth) is used to analyzed considering the characteristics of the sea area and the density of marine use



District	Grid size		Area
District	3,	1.5'	(km²)
Busan	130	8 <b>-</b> 8	
	Total 130		3,292
Gyeongnam	402	-	10,223
	Total 404		10,223
Jeju	430	528	44.450
	Total 958		14,459

- Application of grid subdivision of Marine Spatial Assessment planning (1)
  - Aquaculture: Comparison of application of 3' (present) and 1' (improvement) grid
  - In comparison to the Raw data, there is an overestimation of 11.7 times for the 3' grid and 6.3 times for the 1' grid

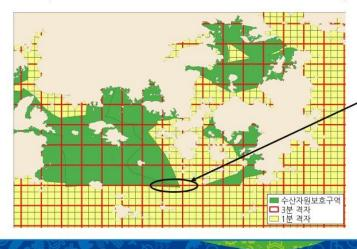


The area through gridding becomes larger compared to the area of the raw data causes of overestimation based on 3' grid

Data	Grid area (km²)	Overestimation Ratio
Raw data	535	1
3' grid	6,263	11.7 times the raw data
1' grid	3,351	6.3 times the raw data

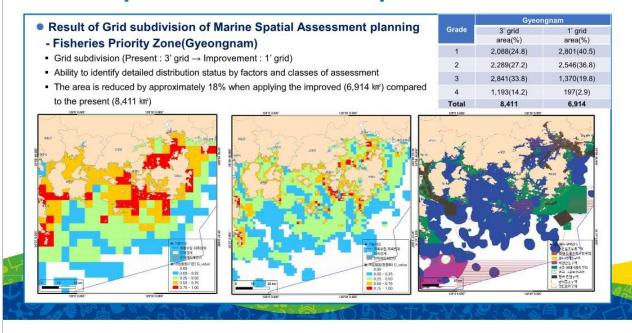
### **Marine Spatial Assessment Improvement**

- Application of grid subdivision of Marine Spatial Assessment planning (2)
  - Fisheries Resources Protection Area: Comparison of application of 3'(present) and 1'(improvement) grid
  - In comparison to the Raw data, there is an overestimation of 2.3 times for the 3' grid and 1.6 times for the 1' grid





The area through gridding becomes larger compared to the area of the raw data causes of overestimation based on 3' grid

Data	Grid area (km²)	Overestimation Ratio
Raw data	1,045	1
3' grid	2,434	2 times the raw data
1' grid	1,674	1.6 times the raw data

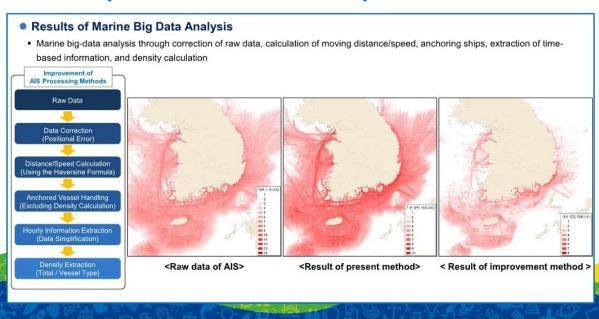


#### **Marine Spatial Assessment Improvement**

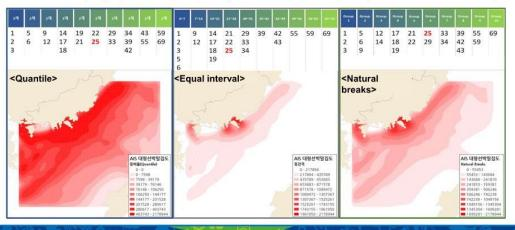




### **Marine Spatial Assessment Improvement**



- Comparison of classification methods Marine Spatial Assessment
  - Quantile : Classify the entire range of values into the same number of samples for each class
  - Equal interval : Classify the entire range of values at equal intervals
  - · Natural breaks: Classify to groups of similar values, Identify the distribution of overall values (similar to the K-means method)



#### **Concluding Remarks**

- Marine Spatial Assessment can be employed for the scientific and objective formulation of Marine Spatial Planning through the utilization of various marine activity data
- Marine Spatial Assessment is constrained by the absence of diverse and comprehensive data
- A review of grid size configuration is essential to evaluate diverse forms of data across different Marine Use Zones

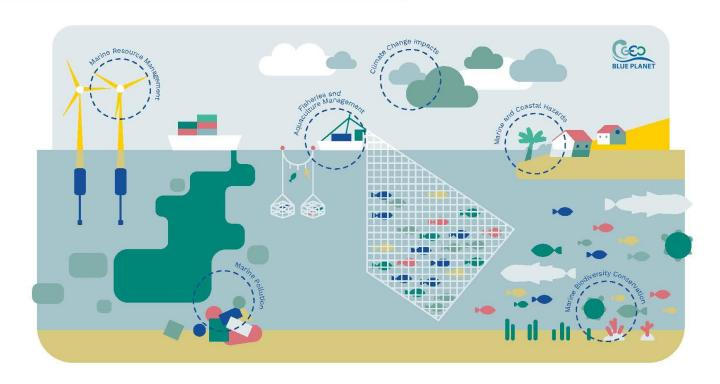


## **BRIDGING THE GAP**

between ocean and coastal observational data and societal needs to deliver actionable information

Who we are The GEO Blue Planet Initiative is the coastal and ocean arm of the Group on Earth Observations (GEO) that aims to ensure the sustained development and use of ocean and coastal observational data for policy and decision-making. We do this by working with stakeholders to understand their information needs and connecting them with available data and products.

GEO Blue Planet is an open community and all who share the interests of the GEO Blue Planet community are welcome to join.



The GEO Blue Planet Secretariat is currently supported by the United States, the European Union and Korea.













#### What we do

GEO Blue Planet works with stakeholders to identify their ocean and coastal information needs, codesign responsive tools and products, and build capacity to strengthen and transfer capabilities.



Activities are selected based on stakeholder needs and currently focus on ocean and coastal observations for the following topics:



















Marine Litter

Eutrophication

Spills

Coastal Geomorphology Changes

Fisheries sy

Sargassum

Flooding & Inundation

Marine Policy



All activities support and contribute to the UN Decade of Ocean Science for Sustainable Development

#### Join us

If you are interested in being a part of GEO Blue Planet, please contact the Secretariat via info@geoblueplanet.org.



geoblueplanet.org



@GEOBluePlanet



**GEO Blue Planet** 

